Rick Miera Councilor

Bill Woldman Councilor

Mel Knight Councilor

James F. Fahey, Jr.

Mayor

John P. Alsobrook, II Councilor

> Zachary Burkett Councilor

> > Stuart Murray Councilor

Sunding Date Carlied

AGENDA

Village of Corrales Governing Body February 13, 2024, 6:30pm

This will be an in-person meeting at the Village of Corrales Council Chambers, 4324 Corrales Road, Corrales, NM 87048, which the public is allowed to attend.

Zoom access is available and participants are encouraged to join **before 6:35 p.m.** To join the Zoom meeting call: **1-669-900-6833**, or go to Zoom.com and click "**Join a Meeting**."

Meeting ID: 815 5923 8746 Passcode: 034716

For any questions regarding the meeting, please call the Village Clerk, Melanie Romero, at 505-897-0502

A. CALL TO ORDER AND PLEDGE OF ALLEGIANCE

B. GOVERNING BODY PRESENT

C. APPROVAL OF AGENDA

D. PRESENTATIONS

- 1. Employee Recognition Police Chief Victor Mangiacapra III for 21 years of service to the Corrales Police Department
- 2. Comprehensive Plan Update Committee Chair Chris Allen

E. REPORTS:

- 1. Administrator's Report
- **F. COUNCILORS FORUM:** This section is for informational purposes only, not for discussion and debate, to inform the Governing Body of an issue or concern that would not be addressed on the agenda during the business session.
- **G. CORRALEÑOS FORUM:** This section is for informational purposes only, not for discussion and debate, to inform the governing body of an issue or concern that would not be addressed on the agenda during the business session. There is a 3-minute time limit, additional time can only be granted by the presiding officer.

There will be a sign-up sheet at the door for participants who would like to speak. Anyone wishing to speak must sign in before the meeting begins at 6:30. To speak via Zoom, call the Village Clerk, Melanie Romero, at 505-897-0502 no later than 12:00 pm on Tuesday, February 13, 2024.

H. CONSENT AGENDA

- 1. Approval of Minutes for January 23, 2024, Regular Council Meeting
- 2. Approval of Minutes for January 23, 2024, Special Meeting Appeal Hearing
- 3. Approval of Findings and Conclusions from January 23, 2024, Appeal Hearing

- 4. Approval of Resolution 24-04 BAR
- 5. Approval of Resolution 24-05 Approval to Participate in Municipal Arterial Program (MAP
- 6. Approval of Resolution 24-06 Approval to Participate in the 2024/2025 Local Government Road Fund Co-Op Agreement Program
- 7. Approval of ¡Viva Corrales! Event Application

I. ITEMS REMOVED FROM CONSENT AGENDA

J. NEW BUSINESS

- 1. Consideration, Action, and Approval of Resolution 24-07, Approval and Adoption of the Corrales Master Trails Plan
- 2. Consideration, Action, and Approval of Resolution 24-08, Approval to Publish Notice of Hearing for Ordinance 24-02, Repealing Section 2-60 of Village Code Relating to Meetings of The Governing Body
- **3.** Discussion of Bond Projects and Approval of Direction to Bond Counsel to Proceed with Preparation of Bond Sale

K. ANNOUNCEMENTS/FUTURE AGENDA ITEMS:

- 1. Quarterly Update from Corrales MainStreet 2/27/24
- 2. Approval of Ordinance 24-02 3/12/24
- 3. Approval and Adoption of Rules of Procedure 3/12/24
- 4. Report from Multi-Use Facility Committee 3/12/24

L. ADJOURNMENT

A COPY OF THE AGENDA MAY BE OBTAINED ON THE WEBSITE: <u>www.corrales-nm.org</u> by clicking on "I'm Looking For & Agendas/Minutes"

If you are an individual with a disability who is in need of a reader, amplifier, qualified sign language interpreter, or any other form of auxiliary aid or service to attend or participate in the hearing or meeting, please contact the Village Clerk at the Village Offices located at

4324 Corrales Road, at least five (5) days prior to the meeting or as soon as possible. The Council Chambers are now equipped with a hearing-aid accessible loop hearing system. Public documents, including the agenda and minutes, can be provided in various accessible formats. Please contact the Village Clerk at 897-0502, or by e-mail at mromero@corrales-nm.org if a summary or other type of accessible format is needed.

NEXT REGULAR COUNCIL MEETING: February 27, 2023, at 6:30 pm

I certify that notice of the Public Meeting has been given in compliance with the Open Meetings Act, Section 10-15-1 through 10-15-4 NMSA 1978 and the Open Meetings Resolution 23-75. I certify that this agenda was posted on: February 9, 2023.

Marilfomero

Melanie L. Romero, Village Clerk

Consent agenda

•	Draft Minutes for January 23, 2024 Regular Meeting	Pg	04
•	Draft Minutes for January 23, 2024 Appeal Hearing	Pg	08
•	Findings and Conclusions from Jan. 23 Appeal Hearing	Pg	10
•	Resolution 24-04	Pg	13
•	Resolution 24-05	Pg	15
•	Resolution 24-06	Pg	24
•	¡Viva Corrales! Event Application	Pg	30

At the January 23, 2024 regular council meeting, council members approved a distribution of lodger's tax funds for the Corrales Arts Society's Art Studio Tour. During that approval, council members asked for more information regarding how the funds will be spent. Members of the CAST planning group submitted documents from last year's tour to show how they decided on the estimates used for the funding request. These documents can be found on page 40 of this packet. Rick Miera Councilor

Bill Woldman Councilor

Mel Knight Councilor

James F. Fahey, Jr.

Mayor

E CORRACCE TABLE

John P. Alsobrook, II Councilor

> Zachary Burkett Councilor

> > Stuart Murray Councilor

DRAFT MINUTES

Village of Corrales Governing Body January 23, 2024, 6:30pm

A. CALL TO ORDER AND PLEDGE OF ALLEGIANCE Meeting was called to order at 6:30 PM

B. GOVERNING BODY PRESENT

Present for tonight's meeting were Mayor James F. Fahey, Jr; Councilor Rick Miera, Councilor Bill Woldman, Councilor Mel Knight, Councilor John P. Alsobrook II (joined via Zoom at 6:35 PM), Councilor Zachary Burkett, and Councilor Stuart Murray

<u>Timestamps: 00:00:00 - 00:00:57</u>

C. APPROVAL OF AGENDA

Motion: Approve Agenda **Action:** Approve **Moved By:** Councilor Stuart Murray **Seconded By:** Councilor Mel Knight **Vote:** Motion carried with a unanimous voice vote of those present (Councilor John P. Alsobrook II was not present for this motion and vote)

Timestamps: 00:00:57 – 00:01:18

D. REPORTS:

1. Administrator's Report

Village Clerk Melanie Romero gave an update on the Animal Services building. Drawings are being finalized and should be ready to submit for new permits within a few weeks. Target date for completion is still the end of April, 2024.

Deputy Fire Chief Tanya Lattin's health update shows covid and flu numbers are declining for the state. There is still time for residents to receive a covid booster if they have not received one for the 2023-2024 season. Free covid tests are still available at Village Hall, the library and the fire department, but these tests expire at the end of February.

Administrator Ron Curry gave an update on the Wells Fargo ATM on Corrales Road. The bank branch closed in August, but the ATM had remained operational until December. Word from Wells Fargo is that they were trying to change the ATM to a wireless model, but a handle broke during the process. New equipment had to be ordered, and the holidays set the project timeline back. The ATM should be functioning by January 31st, 2024.

Finance Director Reyna Aragon gave the council a mid-year update on the budget and state of finances for the Village.

Administrator Curry shared tab on the Village website homepage called "Starting a Business" that is designed to be a guide on what is needed to open and run a business in the Village.

Councilor Bill Woldman requested Police Chief Vic Mangiacapra answer a few questions regarding an increase in speeding citations listed in his monthly report. Chief Mangiacapra cited having a full staff as one of the reasons for the increase in citations.

Councilor Stuart Murray commended the police department for issuing a CODE RED alert on Monday, January 22nd during the investigation of a shooting at the south end of the Village. Councilor Murray had a few questions regarding the system, which were answered by Deputy Fire Chief Lattin.

Councilor Murray also asked Public Works director Michael Chavez for an update on the work on Sagebrush, and thanked Public Works staff for their hard work.

Councilor Miera mentioned seeing some graffiti on the north end of the Village and asked if there was a graffiti force that cleans that up. Mayor James F. Fahey asked if the graffiti was on SSCAFCA property, because then they would be the proper authority to call.

<u>Timestamps: 00:01:18 – 00:36:18</u>

E. COUNCILORS FORUM: This section is for informational purposes only, not for discussion and debate, to inform the Governing Body of an issue or concern that would not be addressed on the agenda during the business session.

Councilor Mel Knight attended the MRGCD informational meeting for farmers and irrigators. She said the MRGCD will have a dedicated page on their website for the Corrales siphon project. She also reminds residents that the acequias are primarily for irrigation purposes, and any activity on the ditches related to irrigation takes precedence over people recreating on the ditches.

Councilor Stuart Murray reported his metro transportation board meeting for January had been canceled, but did ask Fire Chief Anthony Martinez for an update on the issue with 911 calls reported on the Village website. He also asked that the Village's noise ordinance be enforced this spring and summer with restaurants hosting live music outdoors.

Timestamps: 00:36:18 – 00:46:56

F. CORRALEÑOS FORUM: This section is for informational purposes only, not for discussion and debate, to inform the governing body of an issue or concern that would not be addressed on the agenda during the business session. There is a 3-minute time limit, additional time can only be granted by the presiding officer.

No residents signed up to address the council at this meeting. *Timestamps:* 00:46:56 - 00:47:16

G. CONSENT AGENDA

- 1. Approval of Minutes for January 9, Regular Council Meeting
- **2.** Approval of Third Renewal of Professional Services Agreement with New Mexico Local Government Law, LLC (Attorney Services).
- **3.** Approval of Out of State Travel Request for Deputy Chief of Operations Nick Molinari to travel to Florida to Receive Training and Inspect the New Airboat for the Fire Department.

Motion: Approve Consent Agenda **Action:** Approve **Moved By:** Councilor Rick Miera **Seconded By:** Councilor Bill Woldman **Vote:** Motion carried with a unanimous voice vote.

<u>Timestamps: 00:47:16 - 00:48:15</u>

H. ITEMS REMOVED FROM CONSENT AGENDA

No items were removed from the consent agenda

I. NEW BUSINESS

1. Consideration, Action, and Approval of Resolution 24-01, Lodger's Tax Funds Disbursement to Corrales MainStreet for ¡Viva Corrales!

Motion: Approve Resolution 24-01 **Action:** Approve **Moved By:** Councilor Stuart Murray **Seconded by:** Councilor Mel Knight **Vote:** Councilor Rick Miera: aye; Councilor Bill Woldman: aye; Councilor Mel Knight: aye; Councilor John P. Alsobrook II: aye; Councilor Zachary Burkett: aye; Councilor Stuart Murray: aye. Motion carried with a unanimous vote.

Timestamps: 00:48:15 – 00:49:56

2. Consideration, Action, and Approval of Resolution 24-02, Lodger's Tax Funds Disbursement to Corrales MainStreet for "Stay in Corrales" Rack Cards

Motion: Approve Resolution 24-02 **Action:** Approve **Moved By:** Councilor Stuart Murray **Seconded by:** Councilor Rick Miera **Vote:** Councilor Rick Miera: aye; Councilor Bill Woldman: aye; Councilor Mel Knight: aye; Councilor John P. Alsobrook II: aye; Councilor Zachary Burkett: aye; Councilor Stuart Murray: aye. Motion carried with a unanimous vote.

Timestamps: 00:49:56 – 00:53:14

3. Consideration, Action, and Approval of Resolution 24-03, Lodger's Tax Funds Disbursement to Corrales Society of Artists for Corrales Art Studio Tour

Motion: Approve Resolution 24-03 **Action:** Approve **Moved By:** Councilor Mel Knight **Seconded by:** Councilor Zachary Burkett **Vote:** Councilor Rick Miera: aye; Councilor Bill Woldman: aye; Councilor Mel Knight: aye; Councilor John P. Alsobrook II: aye; Councilor Zachary Burkett: aye; Councilor Stuart Murray: aye. Motion carried with a unanimous vote.

Councilor Murray requested Corrales Society of Artists provide a more detailed budget for how the funds will be spent at the earliest date possible.

Timestamps: 00:53:14 - 00:57:47

4. Discussion of Bond Projects Priorities for Bond Sale

The Village can sell approximately \$2 million in bonds before June 30th, 2024, and keep its millevy rate constant. In November of 2023, voters approved bonds of \$1 million for roads and drainage, \$1 million for fire projects, and \$2 million for farmland preservation and open space land purchases.

After discussion of which projects should be considered for the first sale, the council determined they would like to hear from the bond attorneys at the next regular meeting, February 13, 2024, at 6:30 pm. They would also like the Farmland preservation commission, fire chief and public works director to attend that meeting so further discussion can take place.

Timestamps: 00:57:47 – 01:14:19

5. Discussion on Rules of Procedure for the Governing Body The Council made a few further suggestions for changes on this document. After these changes are made a final draft will be presented to the Council for approval and adoption.

<u>Timestamps: 01:14:19 – 01:24:02</u>

J. CLOSED EXECUTIVE SESSION: The Village Council may go into Closed Executive Session pursuant to the provision of the New Mexico Open Meetings Act adopted by the Village Council, Pursuant to NMSA 1978, Sec. 10-15-1 H (8), the Village Council may convene in Executive Session for the discussion of the purchase, acquisition or disposal of real property or water rights by the public body.

Motion: Take meeting into closed session Action: Approve Moved by: Councilor Bill Woldman Seconded by: Councilor Mel Knight Vote: no objection to closing the meeting was voiced

Meeting was closed at 7:59 PM. The meeting recording was paused for the executive session, but a technical issue led to the recording not restarting after the meeting was reopened.

Motion: Resume Open Meeting **Action:** Approve **Moved by:** Councilor Stuart Murray **Seconded by:** Councilor Mel Knight **Vote:** Motion carried with a unanimous voice vote

Open meeting resumed at 8:25 PM THE CLOSED SESSION WAS FOR INFORMATIONAL PURPOSES ONLY NO DECISIONS WERE MADE NOR VOTES TAKEN DURING THE CLOSED SESSION.

Timestamps: 01:24:02

- **K.** ANNOUNCEMENTS/FUTURE AGENDA ITEMS:
 - 1. Trails Master Plan 2/13
 - **2.** Bond discussion 2/13
- L. ADJOURNMENT: Meeting was adjourned at 8:30 PM

A COPY OF THE MINUTES MAY BE OBTAINED ON THE WEBSITE: <u>www.corrales-nm.org</u> by clicking on "I'm Looking For & Agendas/Minutes"

PASSED, APPROVED AND ADOPTED this 13 day of February, 2024

VILLAGE OF CORRALES:

James F. Fahey, Mayor

ATTEST:

Melanie L. Romero, Village Clerk (SEAL) **Rick Miera** Councilor

Bill Woldman Councilor

Mel Knight Councilor

James F. Fahey, Jr.

Mayor

DRAFT MINUTES

Village of Corrales Governing Body Special Meeting January 23, 2024 at 5:30 pm

A. CALL TO ORDER AND PLEDGE OF ALLEGIANCE

The meeting was called to order at 5:31 PM

B. GOVERNING BODY PRESENT

Present for tonight's meeting were Mayor James F. Fahey Jr, Councilor Rick Miera, Councilor Bill Woldman, Councilor Mel Knight, Councilor Zachary Burkett, and Councilor Stuart Murray. Councilor John P. Alsobrook, II was absent.

Timestamps: 00:00:00 – 00:01:15

C. APPROVAL OF AGENDA

Motion: Approve Agenda Action: Approve Moved By: Councilor Bill Woldman Seconded By: Councilor Mel Knight Vote: Motion carried with a unanimous voice vote of those present.

Councilor Stuart Murray recused himself from further voting during the meeting, citing an inquiry he had made that may have lead to the need for the Hemporium to submit an amended site development plan to the Planning and Zoning Commission, which then lead to this hearing. No councilors had an objection to Councilor Murray's recusal.

Timestamps: 00:01:15 – 00:02:15

D. NEW BUSINESS

1. Appeal Hearing on SDP 23-03 Site Development Plan for the Corrales Hemporium, 4484 Corrales Road.

Motion: Deny Appeal Action: Approve Moved By: Councilor Zachary Burkett

There was no second to this motion, so the motion was not voted on

Motion: Approve Appeal Action: Approve Moved By: Councilor Mel Knight Seconded By: Councilor Bill Woldman Vote: Councilor Rick Miera: aye; Councilor Bill Woldman: aye; Councilor Mel Knight: aye; Councilor Zachary Burkett: no. Councilor Stuart Murray did not vote. Motion carried with a 3 to 1 vote in favor of granting the applicant's appeal.



John P. Alsobrook, II Councilor

> Zachary Burkett Councilor

> > Stuart Murray Councilor

The Village attorney will draw up the findings of fact which will be approved by the council at their next meeting to be held Tuesday, February 13, 2024, at 6:30 PM

<u>Timestamps: 00:02:15 - 00:42:20</u>

E. ADJOURNMENT

The Meeting was adjourned at 6:14 PM

<u>Timestamps: 00:42:20 - 00:42:44</u>

A COPY OF THE MINUTES MAY BE OBTAINED ON THE WEBSITE: <u>www.corrales-nm.org</u> by clicking on "I'm Looking For & Agendas/Minutes"

PASSED, APPROVED AND ADOPTED this 13th day of February 2024

VILLAGE OF CORRALES:

James F. Fahey, Mayor

ATTEST:

Melanie L. Romero, Village Clerk (SEAL)

VILLAGE OF CORRALES VILLAGE COUNCIL'S FINDINGS AND CONCLUSIONS APPEAL OF PLANNING & ZONING COMMISSION CONDITION FOR APPROVAL OF SITE DEVELOPMENT PLAN 23-03

IN THE MATTER OF: Case No. SDP 23-03, Appeal of Planning and Zoning Commission (the "Commission") condition of a six-foot buffer wall on east and south sides of facility.

Corrales Hemporium, LLC ("Appellant") appeals one condition imposed by the Commission in its approval of SDP 23-03, that Appellant provide a six-foot (6') buffer fence/wall on the east and south sides of Appellant's facility, where its commercial use abuts residential properties.

Upon presentation of the appeal argument and the Village Council having taken sworn testimony, considered relevant evidence in the record and arguments of the parties, considered the information outlined within the Staff Report and the Council being otherwise well and sufficiently advised, the Council hereby **APPROVES** Appellant appeal of the buffer fence/wall condition, its findings and conclusions being as follows:

1. Pursuant to Section 18-37(d)(11) of the Village's Code of Ordinances, Appellant submitted a Site Development Plan (SDP 22-03) for a proposed cannabis retail facility in an existing commercial building located at 4484 Corrales Road. The site drawing submitted with SDP 22-03 showed a "Six foot solid wall and 5 ft. landscaping buffer required" on the east and south sides of the facility's parking lot, where the commercial use abuts residential properties, in accordance with Village Code § 18-40(d)(1)(f)(ii).

2. At its June 15, 2022, meeting, the Commission approved Appellant's Site Development Plan with following conditions: that the site drawing be resubmitted with the signature and seal of a licensed architect; that no parking be permitted on the west side of the facility (facing Corrales Road) and that "no parking signs" be placed on the west-facing exterior wall of the facility; and that a shed and carport in the parking lot east of the building be removed in order to provide at least ten (10) parking spaces in the parking lot.

3. Appellant subsequently submitted its site drawing signed and sealed by a licensed architect to the P&Z Administrator.

4. After concerns were raised that the Appellant was not in compliance with the other conditions of the Commission's approval of SDP 22-03, Appellant sought to modify those conditions by submitting a new Site Development Plan (SDP 23-03), with a revised site drawing. The revised drawing showed ten (10) parking spaces, including a designated ADA parking space, without removal of the shed and carport. Although it was not called out in the drawing, the revised drawing also omitted the six-foot wall included in its original SDP 22-03 drawing.

The Commission considered Appellant's new SDP 23-03 at its meeting of November 15, 2023.

6. The Commission approved Appellant's new SDP 23-03 with three conditions: that Appellant provide a six-foot buffer fence/wall on the east and south sides of the facility's parking lot (as originally shown in Appellant's drawing submitted with SDP 22-03); that one ADA-compliant handicapped parking spot be properly marked; and that two 12" X 18" "no parking" signs be placed on the west side of the building. These conditions were memorialized in a letter to Appellant dated November 20, 2023, from P&Z Administrator Laurie Stout.

7. Appellant timely appealed one condition of the Commission's decision by letter dated December 5, 2023, to the Village Governing Body, requesting that the condition of erecting the six-foot buffer wall or fence be eliminated.

8. The Village Council considered Appellant's appeal of the buffer wall/fence condition at a public hearing held January 23, 2024.

9. At the hearing, the Council considered argument, testimony and documents in the record, indicating that the owners of the neighboring residential property to the east feel that the existing trees and foliage are a sufficient barrier, and that the owner(s) of the residential property to the south have not responded to inquiries regarding the matter.

10. Feeling that the existing trees, foliage, and chain-link fence (to the south) provided a sufficient alternative to the wall or fence required by SDP 23-03, the Council voted to approve the appeal and eliminate the requirement of a wall or fence on the east and south sides of the facility.

11. No other conditions of the Commission's approval of SDP 23-03 were appealed.

11

PASSED, APPROVED AND ADOPTED by the Governing Body of the Village of Corrales, New Mexico, this 13th day of February, 2024.

APPROVED:

James F. Fahey, Mayor

ATTEST:

Melanie L. Romero, Village Clerk



VILLAGE OF CORRALES

RESOLUTION NO. 24-04

AUTHORIZING ADJUSTMENTS OF VARIOUS

FUNDS FOR FISCAL YEAR 2023-2024

WHEREAS, additional revenues, expenditures and reimbursements need to be adjusted in the FY 2023-2024 Budget, see attachment A;

THEREFORE, BE IT RESOLVED that the Governing Body of the Village of Corrales authorizes adjustment of various funds and authorizes the Administration to submit this Resolution to the Department of Finance and Administration for review and approval.

APPROVED this 13th day of February 2024.

VILLAGE OF CORRALES

James F. Fahey, Jr. MD, Mayor

ATTEST:

Melanie L. Romero, Village Clerk (SEAL)

N	
õ	
Ñ	
8	
4	
N	
4	
сп	
D	
\leq	

SCHEDULE OF BUDGET ADJUSTMENTS	Financial Management Bureau	Local Government Division	Department of Finance and Administration
--------------------------------	-----------------------------	---------------------------	--

ATTEST: Title	Arrange (A) (B) ENTITY RESOLLUTION NUMBER 241-0000-37150 241-0000-41020 241-0000-41020 241-0000-42010 241-0000-42010 241-0000-42010 241-0000-42010 241-0000-42010 241-0000-42010 241-0000-42010 241-0000-42010 241-0000-42010 241-0000-42010 241-0000-45030 314-0000-45030 240-0000-45030 240-0000-45010 14-0000-45030 240-0000-46010 240-0000-46010 14-0000-45030 240-0000-46010 240-0000-46010 14-0000-46010 140-0000-46010 14-0000-46010 14-0000-46010 140-0000-46010 14-0000-46010 14-0000-46010 140-0000-46010 14-0000-46010 14-0000-46010 140-0000-46010 14-0000-46010 14-0000-46010 140-0000-46010 14-0000-46010 14-0000-46010 140-0000-46010 14-0000-46010 14-0000-46010 140-0000-46010 14-0000-46010 14-0000-46010 140-0000-46010 14-0000-46010 14-0000-46010 140-0000-46010 14-00000-46010 14-0000-46010 <th>REVISED 12/08/06 ENTITY NAME: Village of Corrales FISCAL YEAR: 2023/2024</th>	REVISED 12/08/06 ENTITY NAME: Village of Corrales FISCAL YEAR: 2023/2024
	REVENUE EXPENDITURE TRANSFER (TO or FROM)	
(Date)	(D) APPROVED BUDGET 0.00 0.00 0.00 0.00 0.00 0.00 0.00 0.	
,	(E) ADJUSTMENT 90132.30 70200.00 5370.30 5370.30 3155 585.00 90000.00 50000.00 63.00 63.00 4674.78 4674.78	
Mayor/Board Chairman	(F) ADJUSTED BUDGET 90132.30 70200.00 5370.30 5370.30 5370.30 5385.00 1755.00 50000.00 5000.00 5000.00 5000.00 5000.00 5000.00 5000.00 5000.00 5000.00 5000.00 5000.00 5000.00 5000.00 5000.00 5000.00 5000.00 500	
an (Date)	(c)	For Local Government Division use only:



VILLAGE OF CORRALES

RESOLUTION NO. 24-05

APPROVAL TO PARTICIPATE IN MUNICIPAL ARTERIAL PROGRAM (MAP) ADMINISTERED BY NEW MEXICO DEPARTMENT OF TRANSPORTATION

WHEREAS, The proposed project is aimed at Meadowlark Lane between Loma Larga Road to Corrales Road (NM 448) and;

WHEREAS, the proposed work is necessary for the public good, convenience, and public welfare, and;

WHEREAS, the project will serve the public of the municipality and the county

NOW THEREFORE, BE IT RESOLVED BY THE VILLAGE OF CORRALES, NEW MEXICO GOVERNING BODY, that:

- 1. The Corrales Village Council supports submitting the project to reconstruct and repave Meadowlark Lane from Loma Larga Road to Corales Road (NM 448); and
- 2. The Corrales Village Council authorizes the Village of Corrales to execute an agreement as required by the New Mexico Department of Transportation.

ACCEPTED AND APPROVED this 13th day of February 2024 in regular session by the Village of Corrales Governing Body.

VILLAGE OF CORRALES

ATTEST:

James F. Fahey, Jr, MD, Mayor

Melanie L. Romero, Village Clerk

2025 MAP Application

Meadowlark Lane Repave

Reconstruct and repave Meadowlark Lane from Loma Larga Road to NM448 (Corrales Road)



Village of Corrales 4324 Corrales Rd. Corrales, NM 87048 Phone: 897-0502 Fax: 897-7217 Email: Villageadminstrator@corrales-nm.org

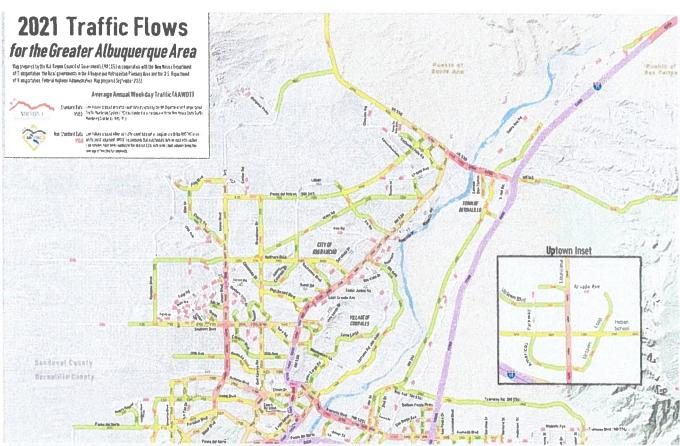
Repave Meadowlark Lane from NM448(Corrales Road) to Loma larga Road

The Village of Corrales appreciates the invitation for the 2025 Municipal Arterial Program (MAP). We are submitting an application for 2025 MAP funding to repave Meadowlark Lane from Loma Larga Road to NM448 (Corrales Road). Meadowlark Lane connects NM448 to NM528 to the South via Loma Larga Road . Meadowlark Lane also connects NM448 to NM528 Via Sara Road to the West. Meadowlark lane is our highest volume road carring traffic from NM448 to Loma Larga Road. Meadowlark Lane will be reconstructed utilizing design drawings that were completed using 2023 Map funds. Reconstruction will involve pulverizing and repurposing material as base for the new road surface. The new road will be five feet wider to accomidate a bike/pedestrian path. This route is also part of the MRCOG Long Range Bikeway System 2040. We will repave with 3" of asphalt (HMA SP3 with 70-22).

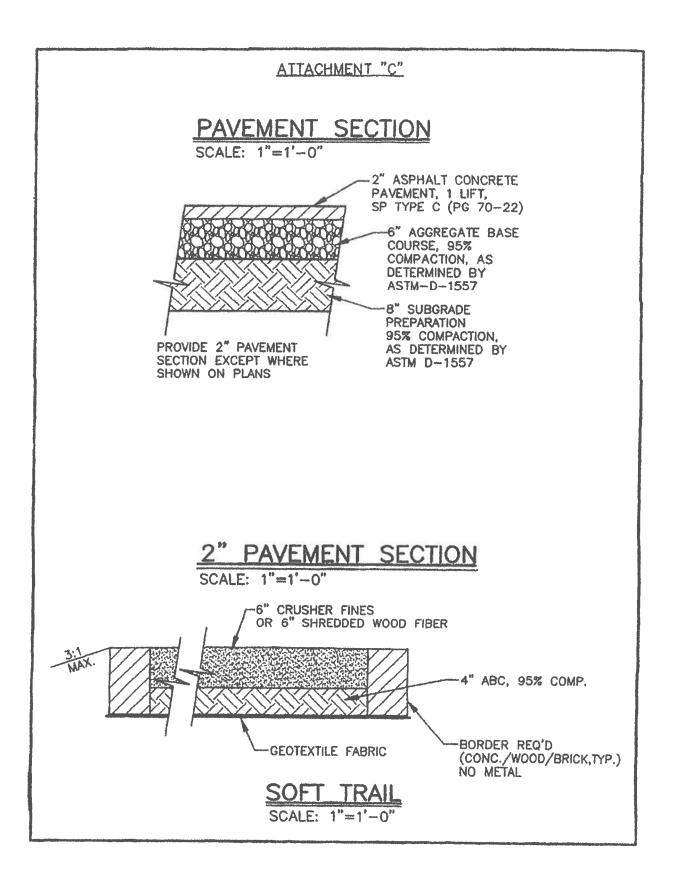
Cost Estimate West Meadowlark Repave

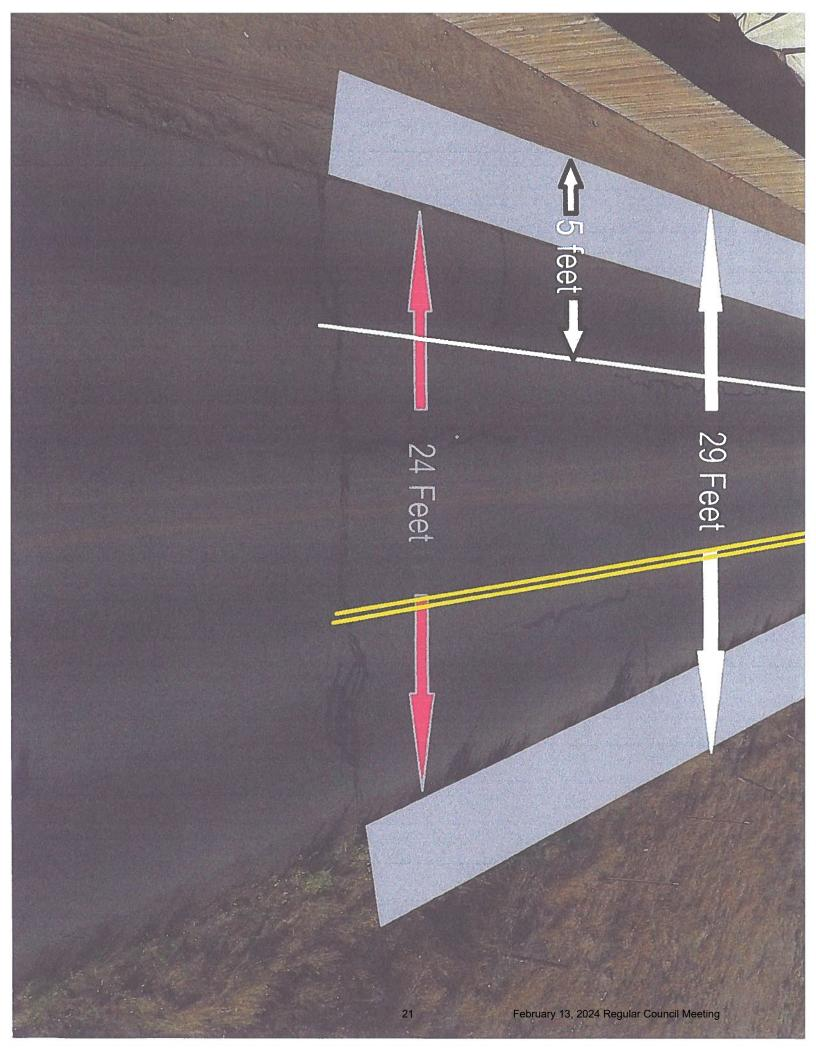
Corrales Road to Loma Larga with Bike/Pedestrian path

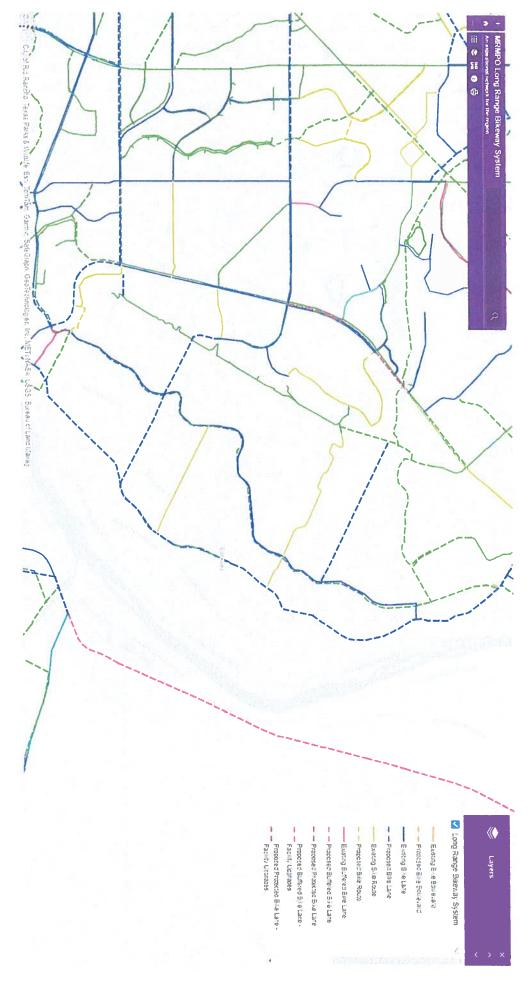
Item	Description	Unit	Quantity	Unit Cost	Cost
Roadway					
1	Pulverize existing asphalt up to 6"	SY	16,670	\$3.25	\$54,177.50
2	Subgrade Prep 6" @ 95% compaction	SY	16,670	\$1.75	\$29,172.50
3	Soil Export/import	СҮ	500	\$26.00	\$13,000.00
4	Construction Staking	HR	140	\$180.00	\$25,200.00
5	3" B Res w/PG 70-22 NMDOT SP3	SY	16,670	\$20.00	\$333,400.00
6	Base Course	TN	2,243	54.90	\$123,140.70
7	Prime Coat	TN	7.2	\$800.00	\$5,760.00
8	Traffic Control	Day	24	\$940.00	\$22,560.00
9	Flagging	Day	24	\$612.54	\$14,700.96
10	Mobilization	Day	1	\$50.00	\$50.00
11	Density Testing	HR	60	\$130.00	\$7,800.00
12	4" Reflectorized Striping	LF	25,005.00	\$.30	\$7,501.50
	Subtotal				\$636,463.16
	Engineering Oversite	5%	1	\$31,823.16	\$31,823.16
	Quality Testing	HR	60	\$130.00	\$7,800.00
	NMGRT @ 7.8125				\$52,819.24
	Total Cost				\$728,905.56



Traffic Volumes











VILLAGE OF CORRALES STATE OF NEW MEXICO

RESOLUTION NO. 24-06

RESOLUTION FOR APPROVAL TO PARTICIPATE IN THE 2024/2025 LOCAL GOVERNMENT ROAD FUND CO-OP AGREEMENT PROGRAM

WHEREAS, The New Mexico Department of Transportation District III has notified the Village of Corrales that the Village is invited to participate in the 2024/2025 Co-operative Funding Program, and;

WHEREAS, the proposed work is necessary for public good, convenience, and public welfare, and;

WHEREAS, the project will serve the public of the municipality, county, and school district;

NOW, THEREFORE, BE IT RESOLVED BY THE VILLAGE OF CORRALES, NEW MEXICO GOVERNING BODY, that:

- 1. The Corrales Village Council strongly supports the proposed project improvements on the attached documents and
- 2. The Corrales Village Council authorizes the Village of Corrales to execute an agreement as required by the New Mexico Department of Transportation.

APPROVED this 13th day of February 2024.

VILLAGE OF CORRALES

ATTEST:

James F. Fahey, Jr, MD, Mayor

Melanie L. Romero, Village Clerk (SEAL)



VILLAGE OF CORRALES

FAX (505) 897-7217 EMAIL: info@corrales-nm.org WEBSITE: www.corrales-nm.org

PHONE (505) 897-0502 4324 CORRALES ROAD

JAMES F. FAHEY MAYOR

January 29, 2024

NMDOT District 3 Justin Gibson District Engineer P.O. Box 91750 Albuquerque NM 87109

Attention Peter Kubiak, LGRF Coordinator

Dear Mr. Peter Kubiak.

The Village of Corrales is proposing to restripe the roads within the Village of Corrales. We will eradicate striping that is not considered a safe width. We will add shoulder stripes where applicable and narrow oversized lanes. The majority of our roads have no shoulder stripe and adding this stripe would increase safety by slowing drivers. It has been documented that narrower lanes is a calming feature that we hope to utilize within the Village of Corrales

The total cost estimate of this project is estimated to be \$240,000.00 (see preliminary of costs and quantities attached). The Village of Corrales is requesting 75% state funding of \$180,000.00 and will match of \$60,000.00.

The project area was selected based on safety and speed concerns within the Village of Corrales.

The Village of Corrales further certifies that the proposed work is on public streets and facilities and is necessary for the public good and convenience and to serve the public of the municipality. If you have any further questions or require additional documentation, please notify my office.

Sincerely,

Michael Chavez Public Works Director 4324 Corrales Road., Corrales NM 87048 (505)269-1637

Attachments: Estimates for Restriping and Resolution of support

\$546		\$546			2	18	2,183	na		CAMINO VEGA VERDE	32 CAMI
\$2,460	\$1,696	\$764	2	2		30	764		NTOS	CAMINO TODOS LOS SANTOS	<u>. 1 </u>
\$1,966		\$1,966			2	20	7,866			CAMINO RAYO DEL SOL	30 CAMI
\$1,661		\$1,661			~	18	6,645			CAMINO HERMOSA	29 CAMI
\$1,426		\$1,426		~		21	5,707			CAMINO DE LUCIA	28 CAM
\$209		\$209		~		21	837	na	ES	CAMINO DE LOS ARBOLES	27 CAMI
\$2,518		\$2,518	7	2		23.5	2,518	na		CAMINO DE LAS BRISAS	26 CAM
\$23,276	\$17,358	\$5,918	2		2	21.5	7,890			CAMINO DE LA TIERRA	25 CAM
\$395		\$395		~		21	791	na		CAMINO DE LA PALOMA	24 CAM
1,856		\$1,856	~	~		23	1,856	na	DEL NORTE	CAMINO DE CORRALES DEL NORTE	23 CAM
\$374		\$374			~	18	1,496	na		CAMINITO ALEGRE	22 CAM
\$116		\$116			~	17	466	na		CALLE ROJA	21 CALL
\$1,590		\$1,590	1 kultur unun 1		~	17	6,358	na		CALLE DE BLAS	20 CALL
\$13,599	\$10,165	\$3,434	~		~	22	4,579	=		CALLE CONTENTA	19 CALL
\$465		\$465		2		21	1,862	-		CALLE BLANCA NORTH	18 CALL
\$1,274		\$1,274	~	2		23	1,274	—		CALLE BLANCA	17 CALL
\$4,699	\$3,239	\$1,459	~	Z		23	1,459			C DE BACA ROAD	16 C DE
\$50		\$50			~	20	202	na		BERNAVAL PL	15 BERN
\$1,223	\$914	\$309	~		2	22	412	=		BENSCICS RD	14 BENS
\$1,325		\$1,325	2	~		23.5	1,325	na		BAZAN LOOP	13 BAZ/
\$225		\$225			2	20	006	na		BALBOA COURT	12 BALE
\$ 2,189	\$1,636 \$	\$552	2		2	22	737			AUGUST MADER ROAD	11 AUG
\$8,820	\$6,593	\$2,227	Z		2	22	2,970	=		ASHLEY LANE	10 ASHI
\$57		\$57			2	20.5	228	na		ARMIJO COURT	9 ARM
\$1,402		\$1,402			2	20.5	4,168	na		APPLEWOOD ROAD	8 APP
\$2,411		\$2,411	~	~	and 100 p 100 g g 1	23	2,411	na		ANYA ROAD	7 ANY
\$7,980		\$7,980	~	2	this and a special	22.5	7,980	na		ANGEL RD	6 ANG
\$3,341		\$3,341	2	~	in and and 10 to 10	22	3,341	=		ALBINO ROAD	5 ALBI
\$1,728		\$1,728			2	20.5	6,912	na		ALAMOS ROAD	4 ALAI
\$1,648		\$1,648	2	Z		27	1,684	na		ACADEMY DRIVE	3 ACA
IVCat	רומטוכמנוטוז (אי אַב׳יבבוו		Choque		CHRIC	A MUCH	Road Forger		 Parameters in a sub-start spectra summaries, 		2
			Shoulder	Double	Single	Width	Road Length	Strined		Striping by Street	1 Strip
-	~			т	۵		m	D	\cap	A B	

¢۲۵		¢по			<	19	231	na			
\$134		\$134			2	17	536	na	rea determinant de qui de qui - second de qui este		_
\$250		\$250		2		20.5	1,000	na			
99\$		\$66			2	17	265	na			
\$35		\$35			<	C.GT	242	ā		IACOR COLIDT	_
ځځو,2¢	886'T¢	1,00	Y				C / L	מ		INDIGO PL	60 INI
0000	¢1 000	CL25	2		<	22	904	Ξ		HOP TREE TRAIL	59 HC
00000 1776		8555			2	17.5	1,354			FRANCES LANE	58 FR.
9005 		\$226			2	17	903	na		FACULITY LANE	
\$1 147		\$1,147		2	10 y geres 44.4	21	2,294	na	effective for a second s	ESTRELLA BRILLIANTE	- <u></u>
\$400		\$400			2	19.5	1,602	na	VEZ	ENTRADA DE LOS MARTINEZ	
\$667		\$667		**************************************	2	20	2,667			EL REY DRIVE	_
\$858		\$858			2	19	3,543	na			_
78 ¢		\$87			2	19	349	na		EL DORODO COURT	_
\$617		\$6 1 7			2	20	2,467	ทล		EL CAMINO CAMPO	_
\$1,176		\$1,176			2	20	4,703	na	and a spectra provide the state of the state	EL CAMINO ARCO IRIS	-
\$455		\$455			~	20	1,822	na	m	EAST MEADOWLARK LANE	
\$1,132		\$1,132		2		21.5	2,264			EAST LA ENTRADA	
\$771		\$771			2	20	3,086	na		EAST ELLA DRIVE	_
\$1.395	ry y	\$1,395	~		2	22	1,860			DOOLITTLE ROAD	
\$130		\$130		2		21	260	na		DUNA MARTA	
\$146		\$146			2	20	285	na		DONTOMAS	_
\$541		\$541		2		21.5	1,083	na			_
\$3,658		\$3,658	2	2		27	3,658				_
\$1,806		\$1,806	2		2	22	2,408		and the second		_
\$561		\$561	~		~ ~	20	1,123	- na			
\$375		\$375			~ ~	20.5	1,500			DESERT I INA DOAD	
\$400		\$400			~~~	22	T/00,T	ā	and a state of the		
\$4,349		\$4,349		V		2.17	0,070	3			
\$776	to the international database of the data of specific and the second method of the international databases of the second s	9//¢	~			2 4 4	-, CUU	2		CORONADO ROAD	_
805,75		000,20				5 5 7	1 035	ע	Andre general and and an analysis of the specific descent of the	CHIMAJA ROAD	36 0
			~		٢.	22	3.344	na		CIELO AZUL	35 0
00/15	CC3 F3	¢171			2	20	589			CHRISTRIANSON LANE	34 C
۲ ^۲	;	\$1.766		2		21	3,532			CAREY ROAD	33
	~	_			G	-	r	-			_

2
~
~
~
2
2
~
~
2
2
2
V
V
H

240,091.00	-	Total				******	Aug. at 100001-0.			126
										125
ويتعاصبها التام المكامل المراجع والمكالي والمحاصر والمحاصر الا والمكام المراجع المحاصر						323,160				124
\$3,986	\$2,748	\$1,238		~	21	2,476			123 WINDSONG ROAD	123 W
\$8,157		\$8,157	~	2	23	8,157		ARK LANE	122 WEST MEADOWLARK LANE	122 W
1,514	Ş	\$1,514			20 V	6,058		Þ	WEST LA ENTRADA	121 W
\$4,677		\$4,677		2	21.5	9,355	Parameter and a second		120 WEST ELLA DRIVE	120 W
\$190		\$190		N 11477, 88 4	20 V	379	na		119 WATSON COURT	119 W
\$58		\$58		and dealers - de longe	19 V	230	na		VISTA DEL SOL	118 V
\$12,154	\$10,924	\$1,230			19 V	4,921			VILLA DE PAZ	117 V
\$333		\$333	2		22 V	444	na	NRAL	VIERDA DE CHAPARRAL	116 V
\$53		\$53			20 V	213	na		VERONICA COURT	115 V
\$363		\$363			18 √	1,452	na	ST	114 VALVERDE RD WEST	114 V
\$344		\$344			19 √	1,378			VALLE VISTA RD	113 V
\$278		\$278			18.5 √	1,113	na		112 UVA ROAD	112 U
\$4,304		\$4,304	~	V	23	4,304		AD	TODO JUNTOS ROAD	111 T
\$5,891		\$5,891	~		22 √	7,885		DA	TIERRA ENCANTADA	110 T
\$6,117	\$4,563	\$1,555	Z		22 🗸	2,074	Ξ	LES ROAD	TIERRA DE CORRALES ROAD	109 T
\$1,209		\$1,209	Z	Z	23.6	1,209	na		THANES WAY	108 T
\$481	\$287	\$194	~		22 🗸	259	=		TERESITA COURT	107 T
\$405		\$405			19.8 🗸	1,620	na		106 TENORIO ROAD	106 T
\$258		\$258			18 🗸	1,033	na	U	TARGHETTA ROAD	105 T
\$421	n menerati menerati da gan fanga ya mana kata kata menerata kata ngan kata kata ngan kata ngan kata ngan kata n	\$421	Policial and a second		19 🗸	1,686	2		TARGET ROAD	104 T
\$1,050		\$1,050	~		22 √	1,400	na		103 STELLA LN	103 S
\$ 5 5		\$55			19 🗸	220	na		SOL DE ORO	102 S
\$52		\$52			20.5 🗸	209	na		101 SILVA COURT	101 S
\$1,988		\$1,988	V	Z	23	1,988	na		SIERRA VISTA	100 S
\$255		\$255			20 √	1,020	na		SHERLOCK COURT	S 66
\$461		\$461			18.5 √	1,844			SAVANNAH LN	S 86
\$1,070		\$1,070	V	V	28	1,070	na		SANTA MARIA	S 26
r	~		I	H	F G	m	D	0	A 8	



VILLAGE OF CORRALES

Event/Rental Application

The Village of Corrales Event Application is based on ordinances, requirements and regulations for activities hosted by citizens, businesses, and organizations. The requirements are designed to minimize the impact on area residents and businesses. It is required that applicants conform to the current laws, regulations and requirements when acquiring the necessary permits and provide a safe environment for attendees. Failure to comply with the requirements made by the Village Administration within this application will result in the event being shut down and possible legal action. If insurance is required for your event, please attach to the application.

SECTION I – APPLICATION PROCESS

If you have not completed all of the sections, your application may not be approved and permitted.

1.	Complete all sections of this application.
2.	Submit the completed application, along with any permits, site plans or additional required information to the Village Office at least 90 days prior to the event.
 3.	If the event is expected to have > 200 attendees, you will be required to attend the next scheduled Parks and Recreation Commission meeting (held the first Tuesday of each month at the Village Offices at 7:00 p.m.). If approved, it will be submitted to the Village Council for final review and approval. You will then be required to sign the Rental Agreement.
4.	If the event is expected to have < 200 attendees, you will be required to meet with the Director of Parks and Recreation to review your application at least 14 days prior to the event. If approved, once the appropriate fees are collected, the event will be scheduled based on availability.

SECTION II - APPLICANT INFORMATION							
First Name Malla	Last Name	wherrez_	Date Jan 31.20				
Name of Business! Corvales MainStreet							
Is the organization For Profit D Non-Profit 🗘 501(c)(3) D Other (please list)							
Street Address PO Box 1531							
City (orrales		State MM	Zip 87048				
Phone 5. 350. 3955 Cell	N 10	email NISITCON	rales (Jomail.com				
Name of Event VIVa Corrales!							
Date(s) and Hours of Event 4.29/5.3-5.5/5.11/5.18-5.19							
Setup Date & Time TBD		Teardown Date & Time	TBD				
Estimated Attendance 1200 - Total							
Is street closure being requested? YES □ NO ☑ If YES, dates(s) & time							
Briefly describe the event? I VIVA Corrales! is the signature							
event created in 2023 as part of the Arts 3 Cultural							
Taistrict Authorizo	thon proce	55 for CM2	. 2024'5				
event format.	will spar	+ four wield	ends-Ebates				
listed) and inc'	iude mul	Hple Activitie	s and Oras.				
-	30	February 13, 20	24 Regular Council Meeting				

SECTION III - PERMITS

All Vendors must be registered to do business with the Village of Corrales, Village Code of Ordinance Chapter 10, Article III; GRT in Corrales is 7.1875%. The Village of Corrales Locator number for your CRS is 29-504.

Will food or beverages be served at the event?	YES 🗹	NO 🗆
Will you or vendors be cooking or heating food?	YES 🗹	NO 🗆
Do you or the vendors have annual/temporary food permits from the New Mexico Environment Department?	YES D	NO 🗆
Will alcohol be served at the event?	YES D	NOD Y CAST Preview
Will there be amplified sound during the event?	YES 12	NO 🗆
Will there be amplified sound during the event?	YESIZ	

If you answered YES to any of the questions above, you will be required to obtain the necessary permits for the event.

SECTION IV - FACIL	ITIES			
Which facilities do you	u wish to occupy? Please c	heck all that apply.		
La Entrada Park		Salce Park		
Wells Fargo Fiel	d – EAST	Wells Fargo Field – WEST		
The Liam Knight	Pond	V The Top Form Arena PSG		
Rec Center Gym	nasium	Rec Center Swimming Pool		
Rec Center Tenr	nis Courts 236 #	Rec Center Outdoor Basketball Courts		
Robert Bell Skate	e Park 125G ¥	V Village of Corrales Administration Building Parking Lot		
Rec Center Park		Rec Center Parking Lot - WEST		
· · · · ·				
Do you require exclusiv	e use of these facilities?	YESVZ NO D		
Will tents or canopies be	e utilized during the event?	YES NOD "Errowers' Market		
Are tents or canopies fire retardant? YES 🗹 NO 🗆				
Tent Vendor Name Tent Vendor Phone Number				
Please describe (number, size, etc.)				
	<u> </u>			
List of Village Equip	ment to be utilized before	e, during or after the event:		
Electrical?	YES NO D	Voltage/Amps required & Food Trucks		
Parking Barrier?	YES D NO 🖓	Location(s)		
Phone Hookups?	YES D NO D	Number of lines needed		
Water?	YES NO	For what purpose 27256* Horses (?)		
Other?	YES D NO D	Please explain		
Petails are TBD - Format is established				

31

SECTION V - SITE PLAN / TRAFFIC PLAN

Applications must be submitted with a site plan, whether computer-generated or drawn by hand. Please attach your site plan to this application. Site plans should include the following:

1. Traffic Plan

2. Locations and boundaries of the event, including barrier locations

3. Tent and canopy locations, including dimensions

4. Proposed fencing, including entrance and exit gate locations, including planned emergency exits

5. Location of signage for the event

6. On street parking locations

7. Any stage and/or riser locations

8. Proposed portable toilet locations, including handicap accessible and any hand washing stations

9. Trash dumpster locations, size, and placement – You must contact Roadrunner Waste Services directly for these services.

Site plans for Village sites (pdf-file) available at www.Corrales-NM.org/forms

SECTION VI – RENTAL FEES

Rentals are defined as the leasing of identified facilities and sites, for groups or individuals exclusive use when participation rates are no more than 200 users. User groups for the Recreation Center or a park with more than 200 participants **must** have approval of the Parks and Recreation Commission, Village Staff, and Village Council. The Community Center **may not** be rented for groups larger than 50 participants.

Non-renter user groups are those whose organizations contribute directly to the operational program of a facility or a department financially, materially, or with volunteers. The yearly amount of contributions is to be determined and contracted by the appropriate Department Supervisor or designee.

All facilities will be opened and locked by Village Staff. Available hours are sunrise to sunset (with the exception of lighted facilities).

- A users are organizations that provide a community service and/or are 501(c)(3) nonprofit (proof of 501(c)(3) status must be provided).
- B users are those organizations designated as typically charging an entry fee or Village property to make a profit. "B" users will be allowed to use the facility only if the desired use of the facility is approved by the appropriate Department staff or designee (and if anticipated participation exceeds 200 participants with the Parks and Recreation Commission and the Village Council approval).

C users are groups that use facilities for private purposes.

Rental Rates for Facilities and Sites

The following rates are designated for the outlined periods of time. Exceptions may apply. These are the minimum rates to be charged. If a facility or site is to be used for a longer period of time, then a rental agreement will be adjusted to reflect the additional use and time.

There is a sixty (60) Day Advance Reservation on all rentals for events with larger than 200 attendees.

		USERS	
LOCATION	Α	В	С
Swimming Pool (\$250 for 75 people, \$50 for every additional 25 people for 2 hours)			
TopForm Arena (\$40 holding fee Includes 2-hour arena use, \$10.00 per hour for each additional hour)			
Robert Bell Skate Park (\$100.00 an hour)			
Gymnasium (168 participants max per hour)	\$25	\$100	\$50
Village of Corrales Community Center (per hour)	\$10	\$50	\$20
Village of Corrales Senior Center (per hour)	\$10	\$50	\$20
The Liam Knight Pond (per hour)	\$15	\$50	\$20
Parks: La Entrada or Salce (per hour)	\$15	\$50	\$20
Wells Fargo Fields – East or West (per hour per acre)	\$15	\$50	\$20
Recreation Center Parking Lots – East or West (per hour)	\$10	\$20	\$15
Outdoor Sand Volleyball Courts (per hour)	\$10	\$10	\$10
Outdoor Tennis Courts (per hour)	\$2	\$10	\$7
Bocce Ball Court (per hour)	\$2	\$10	\$7

ier Fee	s Where Applicable		
	\$50 to \$250 depending ι	pon event (may be refundable	
	\$20 per hour		
	\$20 per hour		
		aste Services Directly @505-867-9000	
	*Contact Roadrunner W	aste Services Directly @505-867-9000	
ct with th	e Village of Corrales - All	waste services MUST go through them.**	
SECTION VII - RENTAL FEE CALCULATION - FOR PARKS AND RECREATION DEPARTMENT USE ONLY			
Acrea	age:	User Type:	
	Due Date:		
eceipt:		Amt. Received:	
	ct with th ON - FC	\$20 per hour \$20 per hour *Contact Roadrunner W. *Contact Roadrunner W. t with the Village of Corrales – All v ON - FOR PARKS AND RECREA Acreage: Due Date:	

SECTION VIII - FOR INTERNAL USE ONLY

For Village Department Use Only Signature Approval By Department

Department Check List Each Item MUST be 🔨 off…				
Staff	Facilities			
Event Calendar	NM DOT Approval			
Fire Chief's Overtime Yes/No	Noise Permit			
Parks & Recreation Commission Recommendation	Proof Liability Insurance			
Police Chief's Overtime Yes/No	Rental Approval			
Standby Emergency Team	Total Rental Fee			
Utilities / Other	Road Runner Portables			
Electric /Gas Requirements	Road Runner Trash Bin placement & removal			
Phone Requirements	Security			
Water	Tent/Canopy Plan			
Public Works	Traffic Plan			

Comments (use back side of sheet if necessary):

SECTION IX - RENTAL & MISC. FEES - FOR VILLAGE COUNICL USE ON	LY
Total Fees Due (see Sec. VII for Fee Calculations)	\$
Actual Fee Charge	1 \$

Department Signature Approval:

Parks - Rec Commiss	sion -ok	@ 2/1/24 meeting
Department & Signature Fire Department <u>fre attached</u> Police Department <u>fre attached</u> Planning and Zoning <u>fre attached</u> Parks & Recreation <u>Oh Q JI, by Meres</u> Public Works <u>fre attached</u> Village Administration	• J	f Approval (if any) AND associated Dept. costs
Final Event Permit Approval: YES	NO	Date:
Village Representative	34	Title February 13, 2024 Regular Council Meeting Updated 9/9/22

Melanie Romero

From:	Victor Mangiacapra
Sent:	Monday, February 5, 2024 1:34 PM
То:	Laurie Stout; Melanie Romero; Michael Chavez; Anthony J. Martinez; Tanya Lattin
Subject:	RE: Viva Corrales Application

OK w/PD and if funding is available (Lodgers Tax?) we could schedule one Officer to conduct security checks of the various venues from 10:00AM-4:00PM each of the seven dates for a total of 42 hours of Chief's overtime.

-----Original Message-----From: Laurie Stout <LStout@corrales-nm.org> Sent: Monday, February 5, 2024 12:50 PM To: Melanie Romero <MRomero@corrales-nm.org>; Michael Chavez <MChavez@corrales-nm.org>; Anthony J. Martinez <AMartinez@corrales-nm.org>; Tanya Lattin <TLattin@corrales-nm.org>; Victor Mangiacapra <VMangiacapra@corralesnm.org> Subject: RE: Viva Corrales Application

No issues with P&Z.

-----Original Message-----From: Melanie Romero <MRomero@corrales-nm.org> Sent: Monday, February 5, 2024 12:48 PM To: Michael Chavez <MChavez@corrales-nm.org>; Laurie Stout <LStout@corrales-nm.org>; Anthony J. Martinez <AMartinez@corrales-nm.org>; Tanya Lattin <TLattin@corrales-nm.org>; Victor Mangiacapra <VMangiacapra@corralesnm.org> Subject: Vive Corrales Application

Subject: Viva Corrales Application

Good afternoon,

Please take a look at the attached event application for ¡Viva Corrales! This has received approval from the Parks and Rec Commission, and will go before Council on Feb. 13th. Thank you!

Melanie L. Romero Village Clerk 4324 Corrales Rd. Corrales, NM 87048 Office: 505-897-0502 Fax: 505-897-7212 Cell: 505-350-1583

-----Original Message-----From: scans@corrales-nm.org <scans@corrales-nm.org> Sent: Friday, February 2, 2024 2:59 PM To: Melanie Romero <MRomero@corrales-nm.org> Subject: [CAUTION SPOOFING] Viva Corrales Application

Please open the attached document. It was sent to you using a Xerox multifunction printer.

Attachment File Type: pdf, Multi-Page

Melanie Romero

ngiacapra

No issues with P&Z.

-----Original Message-----

From: Melanie Romero <MRomero@corrales-nm.org> Sent: Monday, February 5, 2024 12:48 PM To: Michael Chavez <MChavez@corrales-nm.org>; Laurie Stout <LStout@corrales-nm.org>; Anthony J. Martinez <AMartinez@corrales-nm.org>; Tanya Lattin <TLattin@corrales-nm.org>; Victor Mangiacapra <VMangiacapra@corralesnm.org> Subject: Viva Corrales Application

Good afternoon,

Please take a look at the attached event application for ¡Viva Corrales! This has received approval from the Parks and Rec Commission, and will go before Council on Feb. 13th. Thank you!

Melanie L. Romero Village Clerk 4324 Corrales Rd. Corrales, NM 87048 Office: 505-897-0502 Fax: 505-897-7212 Cell: 505-350-1583

-----Original Message-----From: scans@corrales-nm.org <scans@corrales-nm.org> Sent: Friday, February 2, 2024 2:59 PM To: Melanie Romero <MRomero@corrales-nm.org> Subject: [CAUTION SPOOFING] Viva Corrales Application

Please open the attached document. It was sent to you using a Xerox multifunction printer.

Attachment File Type: pdf, Multi-Page

Multifunction Printer Location: Village Hall Multifunction Printer Name: Xerox AltaLink C8170 (9F:46:44)

For more information on Xerox products and solutions, please visit http://www.xerox.com

Melanie Romero

From:	Anthony J. Martinez
Sent:	Monday, February 5, 2024 3:03 PM
То:	Melanie Romero; Michael Chavez; Laurie Stout; Tanya Lattin; Victor Mangiacapra
Subject:	RE: Viva Corrales Application

Looks good for FD. We will be participating with some of the events.

Anthony J Martinez, Chief Corrales Fire 505-898-7501(office) 505-934-3690 (cell)

This facsimile/e-mail transmission and any accompanying documents may contain health or personnel information that is privileged and confidential. This information is intended only for the use of the individual or entity named above. The authorized recipient of this information is prohibited from disclosing this information to any other party unless required to do so by law or regulation and is required to destroy the information after its stated need has been fulfilled. If the reader of this message is not the intended recipient, you are hereby notified that any disclosure dissertation, copying, or action taken in reliance on the contents of the information contained in this transmission is strictly prohibited. If you have received this communication in error, please immediately notify the sender by telephone and return the original message to us via US Postal Service. Thank you

-----Original Message-----

From: Melanie Romero < MRomero@corrales-nm.org>

Sent: Monday, February 5, 2024 12:48 PM

To: Michael Chavez <MChavez@corrales-nm.org>; Laurie Stout <LStout@corrales-nm.org>; Anthony J. Martinez <AMartinez@corrales-nm.org>; Tanya Lattin <TLattin@corrales-nm.org>; Victor Mangiacapra <VMangiacapra@corrales-nm.org>

Subject: Viva Corrales Application

Good afternoon,

Please take a look at the attached event application for ¡Viva Corrales! This has received approval from the Parks and Rec Commission, and will go before Council on Feb. 13th. Thank you!

Melanie L. Romero Village Clerk 4324 Corrales Rd. Corrales, NM 87048 Office: 505-897-0502 Fax: 505-897-7212 Cell: 505-350-1583

-----Original Message-----

From: scans@corrales-nm.org <scans@corrales-nm.org> Sent: Friday, February 2, 2024 2:59 PM To: Melanie Romero <MRomero@corrales-nm.org> Subject: [CAUTION SPOOFING] Viva Corrales Application

Melanie Romero

ttin; Victor Mangiacapra

Ok with Public Works

From: Anthony J. Martinez
Sent: Monday, February 5, 2024 3:02:35 PM
To: Melanie Romero; Michael Chavez; Laurie Stout; Tanya Lattin; Victor Mangiacapra
Subject: RE: Viva Corrales Application

Looks good for FD. We will be participating with some of the events.

Anthony J Martinez, Chief Corrales Fire 505-898-7501(office) 505-934-3690 (cell)

This facsimile/e-mail transmission and any accompanying documents may contain health or personnel information that is privileged and confidential. This information is intended only for the use of the individual or entity named above. The authorized recipient of this information is prohibited from disclosing this information to any other party unless required to do so by law or regulation and is required to destroy the information after its stated need has been fulfilled. If the reader of this message is not the intended recipient, you are hereby notified that any disclosure dissertation, copying, or action taken in reliance on the contents of the information contained in this transmission is strictly prohibited. If you have received this communication in error, please immediately notify the sender by telephone and return the original message to us via US Postal Service. Thank you

-----Original Message-----

From: Melanie Romero < MRomero@corrales-nm.org>

Sent: Monday, February 5, 2024 12:48 PM

To: Michael Chavez <MChavez@corrales-nm.org>; Laurie Stout <LStout@corrales-nm.org>; Anthony J. Martinez <AMartinez@corrales-nm.org>; Tanya Lattin <TLattin@corrales-nm.org>; Victor Mangiacapra <VMangiacapra@corrales-nm.org> Subject: Viva Corrales Application

Good afternoon,

Please take a look at the attached event application for ¡Viva Corrales! This has received approval from the Parks and Rec Commission, and will go before Council on Feb. 13th. Thank you!

Melanie L. Romero Village Clerk 4324 Corrales Rd. Corrales, NM 87048 Office: 505-897-0502 Fax: 505-897-7212 Cell: 505-350-1583

-----Original Message-----From: scans@corrales-nm.org <scans@corrales-nm.org> Sent: Friday, February 2, 2024 2:59 PM To: Melanie Romero <MRomero@corrales-nm.org> CAST documents requested by council

CAST 2023 details for the Village and Lodgers Tax board

Budget for Media alone without Southwest Art Magazine and Catalog design and print, or social media was \$7500

Jan Turri's media plan for 2023 was \$7,327

A screenshot of the media plan with totals to get that number is inserted below.

PDFs of the invoices provided to me for media only are included in the folder sent with this information

The total of the invoices provided is \$6908.53

Circuises Currents Circuises Currents Circuises Currents Circuites	B 2022 Haskinson	5 5 3 3 3 3 3 3 3 5 5 5 5 5 5 5 5 5 5 5	225 50 195.00 51.00 1,431.00 1,431.00 1,072.00 1,072.00 1,072.00 1,072.00	3 5 5 5 5 5 5 5 160.8 5	5 5 5 5 5 5 5 5 5 5 5 5 5 5 5 5 5 5 5	E HET 448.00 733.00 543.00 1.437.00 9311.20 9311.20 735.00 735.00	5 5 5 5 5 5 5 5 5 5 5 5 5 5 5 5 5 5 5	70.45	5 429 5 725 3 725 3 700 5
Media Nan designed and rescuber pro- boord by Jan Yuru, Furt Goostong PRIAT PRIAT Jahn Carrierin Gamment Jahn Carrierin Gamment Jahn Carrierin Gamment Jahn Mitt Rescher Disavers J	Hankinson Hankinson I Kankinson II Caudee Moyers II Caudee Mayers II Landini II Landi Landini II Landini Landini Landini Landini Lan	5 5 3 3 3 3 3 3 3 5 5 5 5 5 5 5 5 5 5 5	441.00 395.00 231.00 63.00 6.00 1,431.00 1,072.00 1,072.00 2,21.00	Agency Discom 3 5 5 5 5 5 5 5 5 5 5 5 5 5 5 5 5 5 5	5 5 5 5 5 5 5 5 5 5 5 5 5 5 5 5 5 5 5	442.00 399.00 2235.00 2435.00 2435.00 911.20 911.20 225.00	5 5 5 5 5 5 5 5 5 5 5 5 5 5 5 5 5 5 5	14.33 30.67 	5 423 5 429 5 725 5
boro by Jan Curr, Turt Consuling PRUT Autoined Express Constant Contenent The Paper All Constant Contenent The Paper All Constant Contenent Constant Relation Contenent Constant Constant Constant Constant Contene	Hankimon In Kan Kimon In Counter Myres Myres Myres In Counter Myres In Londen Ing Density In Density In Density	s s s s s s s s s s s s s s s s s s s	441.00 395.00 231.00 63.00 6.00 1,431.00 1,072.00 1,072.00 2,21.00	Discount 15% 5 5 5 5 5 5 5 5 5 5 5 5 5	5 5 5 5 5 5 5 5 5 5 5 5 5 5 5 5 5 5 5	442.00 399.00 2235.00 2435.00 2435.00 911.20 911.20 225.00	5 5 5 5 5 5 5 5 5 5 5 5 5 5 5 5 5 5 5	14.33 30.67 	5 423 5 429 5 725 5
Circuisin Currentit Annu Constanti Currentiti Annu Constanti Currenti Annu Constanti Currenti Constanti Currenti Constanti Currenti Curren	Hankimon In Kan Kimon In Counter Myres Myres Myres In Counter Myres In Londen Ing Density In Density In Density	5 5 3 3 3 3 3 3 3 3 3 3 5 5 5 5 5 5 5 5	275.00 275.00 135.00 1,431.00 1,431.00 1,431.00 1,072.00 1,072.00 1,072.00	3 5 5 5 5 5 5 5 5 5 5 5 5 5 5 5 5 5 5 5	5 5 5 5 5 5 5 5 5 5 5 5 5 5 5 5 5 5 5	225.00 225.00 2423.00 2423.00 2423.00 2423.00 2423.00	s 5 5 5 5 5 5 5 5 5	10.07 	5 429 5 725 3 725 3 700 5
Circuises Currents Circuises Currents Circuises Currents Circuites	Hankimon In Kan Kimon In Counter Myres Myres Myres In Counter Myres In Londen Ing Density In Density In Density	5 5 3 3 3 3 3 3 3 3 3 3 5 5 5 5 5 5 5 5	275.00 275.00 135.00 1,431.00 1,431.00 1,431.00 1,072.00 1,072.00 1,072.00	3 5 5 5 5 5 5 5 5 5 5 5 5 5 5 5 5 5 5 5	5 5 5 5 5 5 5 5 5 5 5 5 5 5 5 5 5 5 5	225.00 225.00 2423.00 2423.00 2423.00 2423.00 2423.00	s 5 5 5 5 5 5 5 5 5	10.07 	5 429 5 725 3 725 3 700 5
The Apper. John Street	Nan Useon M Charden Merris Merris Merris See Barker In Landen In Landen In Landen In Seessity In Seessity In Seessity	5 3 3 5 3 3 3 5 5 5 5 5 5 5 5 5 5 5 5 5	234.20 143.20 63.20 1,431.20 1,431.20 1,437.200 1,677.200 2,293.20	5	5 5 5 5 5 5 5 5 5 5 5 5 5 5 5 5 5 5 5	2115.00 2115.00 453.00 [431.00 911.20 911.20 911.20	5 5 5 5 5 5 5 5	1140 5425 7425 7425 7425 7425	5 5 5 5 5 5 5 5 5 5 5 5 5 5
An Aurchin Disaww And Jauryak VI (MK - 400H00) Anta An Aurchin VI (MK - 400H00) Anta An Aurchin Australian Anta An	Il Chandler Il Chandler Myres Adyest Mess terfes Deck Terfes In Londen In Londen In Londen In Denstry In Denstry In Denstry	3 3 3 3 3 5 5 5 5 5 5 5 5 5 5 5 5 5 5 5	224 50 145 50 61 50 143 130 143 130 1,072 00 1,072 00 225 50	s s s s s s s s s s s s s s s s s s s	5 5 5 5 5 5 5 5 5 5 5 5 5 5 5 5 5 5 5	2112.00 65.00 1.40300 9.1120 9.1120 9.1120 9.1120	3 3 3 3 3 3 3 3 3 5 3 5 5 5 5	140 9428 9428 70.65 70.65 70.65	3 225 3 225 5 205 5 205 5 205 5 302 5
AND Ammail VI.MIX - SHORNON enhance Laria fo Here Merican Postmerupe Orio TOTAL - Filter Merican Disky Deh TOTAL - Shaket Someon, Ed Composite Filter Andrew Deh TOTAL - Model - State Orier Chemical Duridor - remained taria Disky Chemical Duridor - State Disky Chemical	M Chandler Myers Myers Mees Barkes Deck Deck Deck Deck Deck Deck Deck Deck	5 5 5 5 5 5 5 5 5 5 5 5 5 5 5 5 5 5 5 5	61.00 1.4)1.00 1.072.00 1.072.00 1.072.00 2251.00	5 160.8 5 160.8 5 160.8 5 160.8	5 5 5 5 5 5	. 65.00 [43]30	3 3 3 3 3 3 3 3 3 3 3 3 3 3 3 3 3 3 3 3	140 9428 9428 70.65 70.65 70.65	3 5 8 70 5 7 5 5 5 5 5 5 5 5 5 5 5 5 5 5 5 5
Landa Fe Alexa Mexican Resimupa TOTAL - Jean Y TOTAL - Motor OUTPOOL OutPool OUTPOOL OutPool	Myers Stess Burkes In Landini Inglills In Density In Density In Density	5 5 5 5 5 5 5 5 5 5 5 5 5 5 5 5 5 5 5 5	61.00 1.4)1.00 1.072.00 1.072.00 1.072.00 2251.00	5 160.8 5 160.8 5 160.8 5 160.8	5 5 5 5 5 5	. 65.00 [43]30	3 3 3 3 3 3 3 3 3 3 3 3 3 3 3 3 3 3 3 3	140 9428 9428 70.65 70.65 70.65	5 700 5 1,537 5 982 5 982
TOTAL - Hann't TOTAL - Hann't Carrulos Media - P3 - Magi Sponso, E0 Carrulos Media - P3 - Magi Sponso, E0 Ca	then Durker Deck In Landwi Ingilis In Devestry In Devestry In Devestry	5 5 5 5 5 5 5 5 5 5 5 5 5 5 5 5 5 5 5 5	1,072.00 1,072.00 1,072.00	5 160.8 5 160.8 5 160.8 5 160.8	5 5 5 5 5 5	143100 91120 91120 225.00	5 5 5 5 5 5 5 5 5 5 5 5 5 5 5 5 5 5 5 5	70.85 70.85 14.20	\$ 1,517 5 5 902 5 90 5 90
TOTAL - Hann't TOTAL - Hann't Carrulos Media - P3 - Magi Sponso, E0 Carrulos Media - P3 - Magi Sponso, E0 Ca	then Durker Deck In Landwi Ingilis In Devestry In Devestry In Devestry	5 5 5 5 5 5 5 5 5 5 5 5 5 5 5 5 5 5 5 5	1,072.00 1,072.00 1,072.00	5 160.8 5 160.8 5 160.8 5 160.8	5 5 5 5 5 5	911 20 911 20 911 20 911 20	5 5 5 5 5 5 5 5 5 5 5 5 5 5 5 5 5 5 5 5	70.85 70.85 14.20	5 3 5 902 5 902 5 903 5 903 5 903 5 903 5 903 5 903 5 903 903 903 903 903 903 903 903 903 903
Control C	la Landini Ingilia Ingilia In Devestry In Devestry	5 5 5 5 5 5 5 5 5 5 5 5 5 5 5 5 5 5 5 5	1,072.00	5 160.5 5	0 5 5 5 5	911 20	5 5 5	X1.85	5 982 5 983 5 983 5 983 5 983 5 983
TOTAL TV BADIO Camuka Media - 19 5 Magit Spores (J. Mu 2009 & SOTE Markon Media - 19 5 Magit Spores (J. Mu 2009 & SOTE Markon Media - 19 5 Magit Spores (J. Mu 2008 - 19 5 Magit Spores (J. Mu	English an Devestry an Devestry an Devestry	5 5 5 5 5 5 5 5 5 5 5 5 5 5 5 5 5 5 5 5	1,072.00	5 160.5 5	0 5 5 5 5	911 20	5 5 5	X1.85	5 982 5 983 5 983 5 983 5 983 5 983
IAN UDD & UIST IAN IIIII IIII IIII III IIII III III III III III III III III	English an Devestry an Devestry an Devestry	\$ 5 8 8	1,072.00	5 160.5 5	\$ 5 5	911 20	5	X1.85	5 3 943 8 319 8 293
OUTBOOK BUILD CONTROL	an Devester an Devester an Devester	5	1,072.00	5 160.5 5	\$ 5 5	225.00	-5	14.20	\$ 319 \$ 293
OUTBOOK BUILD CONTROL	en Devesty an Devesty	5	221 50	5	5	225.00	-5	14.20	\$ 319 \$ 293
Olear Dusheel Outdoor - remnant tate Sens Olear Dusheel Outdoor Sens Dear Channel Outdoor Sens	en Devesty an Devesty	3			5			No. of Street, or other	\$ 293
Olear Dusheel Outdoor - remnant tate Sens Olear Dusheel Outdoor Sens Dear Channel Outdoor Sens	en Devesty an Devesty	3	375.00					17.36	\$ 293
Dear Channel Outdoor Suite Dear Channel Outdoor Suite	an Develop	3	10000000						
Dear Channel Outdoor Silves					5		3		5
THE CONTRACTOR OF A		3			1		.1		1
	an Oceanity	1	4/1.00			475.00	1	29,58	3 104
	an Deventy	3				500.00			1 511
Orar Ournel Outdoor - remnant rate	an Deveury	1	500.00		\$	500 00	5	11.54	1
TOTAL - OUTDOON DIGITAL ONLINE/MOBILE		3	1,975.00	3	3	1,975.00	3	124.67	\$ 2,095
	abl Chandler	5		\$	\$		5	1	\$
distant de la constant	Cos Herrora	\$	640.00	5 184	8 5	544.00		42.18	5 58
KDIG <u>IE com</u> Yola	inda Tyner Ward	5		5	s		5		5
Programmatic Dhaley (Disiley Ads on top 5,000 Wybolics) Brok Wend Mer	ndes Barber	5	NEW	5 3853		\$95.00	3	46.13	5 66
Programmadic VIDED Mar	idee Durker	4	1,000.00	£ 1001	10.5	#50 (O	F 1	63.87	\$ 92
200.com Videe Mir	rides Barkar	5	1	1	3	10 10	3	-	1
SOL con Digity Ma	ideo Barber								
The local division of the local division of the	Myory	5	\$2.00			50.00		411	\$ 3
Tartabaren metter con DitWS	Marris	3	130.00			150.00		22,67	5 36
Consistent An	Truellis ri Plankiment	3	400.00	\$ 400 \$	10 S	340.00		28.24	5 M
	n Hankinson	3	2.940.00	5 410	50 5	2.5.19 00	5	199.04	5 2,72
TOTAL - TOTAL		\$7	A10.00	\$ \$71.8		6,838.20		488.84	

2024 Public Relations (without media - was pro bono until 2024)

Thank you for reaching out and yes, I would like to continue doing the media and helping with PR and yes, I'd like to get some compensation this year. My standard fee for a one off event for media is \$3000 or 15% of gross media purchase plus \$1000 for publicity. I will gladly do this for CSA at 50% off my standard rate. So that is \$1500 plus \$500 for publicity. Total \$2000 plus tax. \$2151.25 (based on current tax).

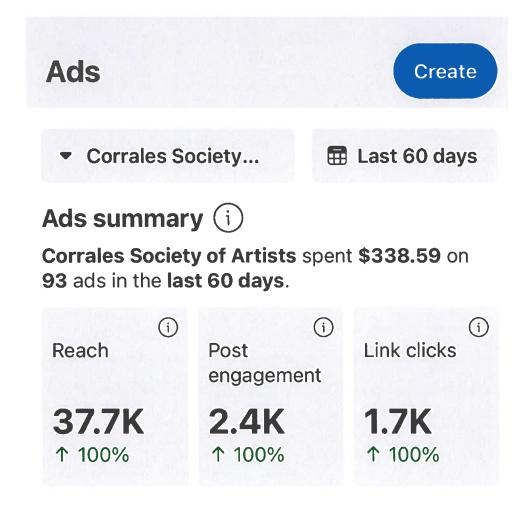
2023 Print material design and printing invoices -

	DATE	INVOICE #
	4/10/20	023 1859
	DUE DA	ATE
	4/25/20)23
DESCRIPTION	HOURS	RATE AMOUN
Design of ads & billboards for CAST	4.2 7	0.00 294.00 T
Thank you for your business!	Subtotal 6.25% Tax (If ag	294.00 oplicable) 18.38
Tanglible items not taxed. Nonprofit NTTC on file.	Total	312.3
All invoices are NET 15. A late fee of 4% per month will be added for late payments.	IUtai	512.5

		UNIE	ſ
	3/13	/2023]
DESCRIPTION	HOURS	RATE	AMOUNT
atalog design and revisions	17.5	70.00	1,225.00 T
nvitation design	1.0	70.00	70.00 T
Nap layout and revisions	4.0	70.00	280.00 T
ostcard design	1.0	70.00	70.00 T
rinting of 2,500 catalogs			2,470.00
rinting of 5,000 postcards			154.00
rinting of 1,000 map handouts			112.00
	1		
	Subtotal		4,381.00
Thank you for your business!			.,
Tanglible items not taxed. Nonprofit NTTC on file.	6.25% Tax	(if applicable)	102.81
All invoices are NET 15. A late fee of 4% per month will be added for late payments.	Total		4,483.81

	4/8/		
DESCRIPTION	HOURS	RATE	AMOUNT
besign of signs for Preview Gallery rinting of 7-4'X4' signs	.6	70.00	42.00 T 170.00
`hank you for your business!	Subtotal		212.00
Thank you for your business! Tanglible items not taxed. Nonprofit NTTC on file.	6.25% Tax	(if applicable)	2.63
All invoices are NET 15. A late fee of 4% per month will be added for late payments.	Total		214.63

2023 Social media ads



			-
	Invoice No.	Invoice Date	Terms
Clear Channel Outdoor	27113763	04/24/2023	Net 45 days
Clear Channel Outdoor PO Box 742025	Amount Due:		\$531.56
Los Angeles, CA 90074-2025 USA		your customer num heck and remit to:	ber and invoice
	Clear Channel C PO Box 742025 Los Angeles, C/ USA		
	Customer No.:	154795	
	Reference No:		
	Contract No.:	1185543-ALB	
TURRI CONSULTING	Agency Name:	Turri Consulting	
Jan Turri	Advertiser Name:	Corrales Society of Ar	lists
144 MIKAELA RD CORRALES NM 87048-6901	POP Report:	https://go.cco.io/8nO6	A59y
	Account Executive:	Susan deVesty	
	Market Name:	Albuquerque	
		1	

INVOICE

Description	Service	e Period	# of Units	Amount
Digital Bulletin - 035102 Fax	04/24/2023	04/30/2023	1	\$500.00 \$31.5
Digital Bulletin - Albuquerque,035102-I-25 ES 0.25mi N/O San Mateo F/S - 2				
SAVE TIME WITH OUR F Source work We are now offering convenient ways for you to receive your tool for managing your account. You can receive invoices b your accounting package (such as Quickbooks or Peach Enroll today @ https://sec	r invoices electr by email, search htree). With Inv	onically. Invoi , view, print ar oice Gateway,	ce Gateway is a se id even download ii you can also subm	voice data directly into
				T
INTRODUCING PROOF OF PE Should photos of your campaign be available you may retrieve them via the w your invoice. Invoices for items associated to production and a NEW PIPEFY CUSTOMER Should you need support with your invoice, making payment, or contacting Cle have a new customer service portal powered by Pipefy. You may access the r portal.pipefy.com/ccoabus	eblink listed in some ancillary s CONTACT PC ear Channel reg new Pipefy Cus	the field labele services may n DRTAL garding your ac tomer Contact		
Customer Number Invoice Number			SUB TOTAL:	\$500.
154795 27113763			TAX:	\$31.
TO ACCESS ONLINE ACCOUNT GO TO: https://secure.billtrust.com/clearchanne	ang/sigmn (TOTAL DUE:	\$531.

 ROLLMENT TOKEN:
 RZT PSF PQX
 February 13, 2024 Regular Council Meeting

 If you have any questions regarding this invoice, please contact us at (877)676-7565 or CCOBilling@clearchannel.com.
 February 13, 2024 Regular Council Meeting

Page 1 of 1

Clear Channel Outdoor PO Box 742025 Los Angeles, CA 90074-2025 USA	Invoice No.	Invoice Date	Terms
	27113926	05/01/2023	Net 45 days
	Amount Due:		\$1,568.11
	Please reference your customer number and invoice number on your check and remit to:		
	Clear Channel C PO Box 742025 Los Angeles, C/ USA		

Customer No.:	154795		
Reference No:			
Contract No.:	1185543-ALB		
Agency Name:	Turri Consulting		
Advertiser Name:	Corrales Society of Artists		
POP Report:	https://go.cco.io/8nO6A59y		
Account Executive:	Susan deVesty		
Market Name:	Albuquerque		

INVOICE

TURRI CONSULTING Jan Turri 144 MIKAELA RD CORRALES NM 87048-6901

Description	Service	Period	# of Units	Amount
Digital Bulletin - 35042 95427	05/01/2023	05/07/2023	2	\$975.0
igital Premiere Panel - 095507 095547	05/01/2023	05/07/2023	2	\$500.0
ax	00.01.2020	00,0112020	-	\$93.1
Digital Bulletin - Albuquerque,035042-I-25 ES 0.33mi S/O San Mateo F/N - 1				
Digital Bulletin - Albuquerque,095427-Paseo Del Norte NS 0.25mi W/O Jefferson F/E - 2				
Digital Premiere Panel - Albuquerque,095547-Unser Blvd ES 806ft S/O Wellspring F/N - 2				
igital Premiere Panel - Rio Rancho,095507-Alameda NW NS 0.12mi W/O Cottonwood Drive F/E - 1				
NETA				
SAVE TIME WITH OUR FI			SERVICE	
We are now offering convenient ways for you to receive your tool for managing your account. You can receive invoices b	r invoices electr	onically. Invoi	ce Gateway is a se	cure, easy-to-use online
your accounting package (such as Quickbooks or Peach	ntree). With Inv	oice Gateway,	you can also subn	nit payments online.
Enroll today @ https://sec	ure.billtrust.con	n/clearchannel	/ig/signin	
	RFORMANCE	WEBLINKS		
Should photos of your campaign be available you may retrieve them via the w your invoice. Invoices for items associated to production and s	eblink listed in t	he field labele	d "POP REPORT"	in the top right corner of
your invoice. Invoices for items associated to production and s NEW PIPEFY CUSTOMER	some ancillary s	services may n	ot contain a referer	ice link.
Should you need support with your invoice, making payment, or contacting Cle have a new customer service portal powered by Pipefy. You may access the r	ear Channel reg	arding your ac	count, we are excit	ed to announce that we
have a new customer service portal powered by Pipefy. You may access the r	new Pipefy Cus	tomer Contact	Portal by utilizing the	he following link: https://
portal.pipefy.com/ccoabus		pport		
	_			
Customer Number Invoice Number			SUB TOTAL:	\$1,475
154795 27113926			TAX:	\$93
ACCESS ONLINE ACCOUNT GO TO: https://secure.billtrust.com/clearchannel/ig/signin			·/	
TO ACCESS ONEINE ACCOUNT GO TO: https://secure.billitust.com/clearchailite	ing/orgran		TOTAL DUE:	\$1,568

If you have any questions regarding this invoice, please contact us at (877)676-7565 or CCOBilling@clearchannel.com.

Page 1 of 1

INVOICE

Invoice Number: 2023ci-105 Date: 4/17/2023 Note our new payment details: Please make checks payable to CTRL+P Publishing 317 Commercial St NE Ste 201 Albuquerque, NM 87102 Phone: 505-300-4087

Bill To: Jan Turri Corrales Society of Artists PO Box 3717 Corrales, NM 87048 Due Date: 5/1/2023

Sales Rep: John Hankinson

PublicationIssueYearAd SizeCard RateDiscountsTax AmountNetSandoval Signposti13 05/05/2320231/8 page wide (4.875"W x 3"H)\$190.00\$41.00\$11.45\$149.00

Total: \$160.45

Payment is due on or before 5/1/2023

PAYMENT TERMS: In order to get your ad to our readers, we have to pay the designer, printer, post office and delivery driver before we print and deliver our publication. <u>We pay them based on your promise to pay us.</u> Help us not be that business that never pays its bills on time.

INVOICE

Invoice Number: 2023-1804 Date: 3/30/2023 Note our new payment details: Please make checks payable to CTRL+P Publishing 317 Commercial St NE Ste 201 Albuquerque, NM 87102 Phone: 505-300-4087

Bill To: Jan Turri Corrales Society of Artists PO Box 3717 Corrales, NM 87048 Due Date: 4/3/2023

Sales Rep: John Hankinson

PublicationIssueYearAd SizeCard RateDiscountsTax AmountNetThe Corrales CommentApril 720231/4 page (4.875"W x 6.125"H)\$175.00 \$18.00 \$12.07\$157.00

Total: \$169.07

Payment is due on or before 4/3/2023

PAYMENT TERMS: In order to get your ad to our readers, we have to pay the designer, printer, post office and delivery driver before we print and deliver our publication. <u>We pay them based on your promise to pay us.</u> Help us not be that business that never pays its bills on time.

INVOICE

Invoice Number: 2023-1805 Date: 3/30/2023 Note our new payment details: Please make checks payable to CTRL+P Publishing 317 Commercial St NE Ste 201 Albuquerque, NM 87102 Phone: 505-300-4087

Bill To: Jan Turri Corrales Society of Artists PO Box 3717 Corrales, NM 87048 Due Date: 4/21/2023

Sales Rep: John Hankinson

PublicationIssueYearAd SizeCard RateDiscountsTax AmountNetThe Corrales CommentApril 2120231/4 page (4.875"W x 6.125"H)\$175.00 \$18.00 \$12.07\$157.00

Total: \$169.07

Payment is due on or before 4/21/2023

PAYMENT TERMS: In order to get your ad to our readers, we have to pay the designer, printer, post office and delivery driver before we print and deliver our publication. <u>We pay them based on your promise to pay us.</u> Help us not be that business that never pays its bills on time.

INVOICE

Invoice Number: 2023-1806 Date: 3/30/2023 Note our new payment details: Please make checks payable to CTRL+P Publishing 317 Commercial St NE Ste 201 Albuquerque, NM 87102 Phone: 505-300-4087

Bill To: Jan Turri Corrales Society of Artists PO Box 3717 Corrales, NM 87048 Due Date: 4/21/2023

Sales Rep: John Hankinson

PublicationIssueYearAd SizeCard RateDiscountsTax AmountNetThe Corrales CommentMay 520231/8 page wide (4.875"W x 3"H)\$95.00\$10.00\$6.53\$85.00

Total: \$91.53

Payment is due on or before 4/21/2023

PAYMENT TERMS: In order to get your ad to our readers, we have to pay the designer, printer, post office and delivery driver before we print and deliver our publication. <u>We pay them based on your promise to pay us.</u> Help us not be that business that never pays its bills on time.

INVOICE

Invoice Number: 2023-2223 Date: 4/27/2023 Note our new payment details: Please make checks payable to CTRL+P Publishing 317 Commercial St NE Ste 201 Albuquerque, NM 87102 Phone: 505-300-4087

Bill To: Jan Turri Corrales Society of Artists PO Box 3717 Corrales, NM 87048 Due Date: 4/27/2023

Sales Rep: John Hankinson

PublicationIssueYearAd SizeCard RateDiscountsTax AmountNetSandoval Signposti12 04/28/232023Full Page (10"W x 12.5"H) \$910.00 \$610.00 \$0.00\$300.00

Total: \$300.00

Payment is due on or before 4/27/2023

PAYMENT TERMS: In order to get your ad to our readers, we have to pay the designer, printer, post office and delivery driver before we print and deliver our publication. <u>We pay them based on your promise to pay us.</u> Help us not be that business that never pays its bills on time.

.... _



www.newsradiokkob.com

Billing Address:

Turri Consulting Attention: Deana Brady horoito C

Send Payment To:

Line Start Date

KKOB-AM Cumulus Media- Albuquerque 3629 Momentum Place Chicago, IL 60689-5336 Billing Inquiries: cmls.ar@cumulus.com

End Date

Property	KKOB-AM				
Invoice #	BB3685239	Order #	1092689		
Invoice Date	05/07/23	Alt Order #			
Invoice Month	May 2023	Deal #			
Invoice Period	05/01/23 - 05/05/23	Flight Dates	05/01/23 - 05/07/23		
Advertiser	Corrales Art Studio	Four	-		
Product	Corrales Art Studio	Four 2023			
Estimate #					
	Account Executive	Linda Landini			
	Sales Office	Local-Albuquerque NM			
	Sales Region	Local			
	Agency Code				
	Advertiser Code				
	Billing Calendar	Broadcast			
	Billing Type	Cash			
	Special Handling				
	Agency Ref				
	Advertiser Ref	8			
	Product 1				
	Product 2				

WO Payments Quick Pay Link: j	payments.wocentral.com/find
-------------------------------	-----------------------------

Description

Quick Pay Code: 7A6AA8AGCH Spots/ Week Start/End Time Rate Туре MTWTFSS Length

1 05/01/23 05/04/23	M-F	7:00 AM-10:00 AM	2222	:15	8	\$40.00	NM		
	End Date <u>MTWTFSS</u> 05/07/23 2222	Spots/Week	Rate \$40.00						
05/01/23 0 Spots: # Ch Day Air D		-	Start/End Time	Length Ad-I	ID			Rate	Туре
3 KKOBA M 05/01			7:00 AM-10:00 AM	:15 May	2023 =	:15			_
18 KKOBA M 05/01	1/23 9:23 AM M-F		7:00 AM-10:00 AM	:15 May	2023 =	:15		\$40.00	NN
6 KKOBA Tu 05/02	2/23 7:43 AM M-F		7:00 AM-10:00 AM	:15 May	2023 =	:15		\$40.00	NN
17 KKOBA Tu 05/02	2/23 8:53 AM M-F		7:00 AM-10:00 AM	:15 May	2023 -	:15		\$40.00	NN
9 KKOBA W 05/03	3/23 7:53 AM M-F		7:00 AM-10:00 AM	:15 May	2023 -	This Weeke	nd	\$40.00	NN
19 KKOBA W 05/03	3/23 8:24 AM M-F		7:00 AM-10:00 AM	:15 May	2023 -	This Weeke	nd	\$40.00	NN
16 KKOBA Th 05/04	4/23 8:42 AM M-F		7:00 AM-10:00 AM	:15 May	2023 -	This Weeke	nd	\$40.00	N٨
12 KKOBA TH 05/04	4/23 9:54 AM M-F		7:00 AM-10:00 AM	:15 May	2023 -	This Weeke	nd	\$40.00	NN
2 05/03/23 05/05/23	M-F	Зр-6р	222	:15	6	\$40.00	NM		
	End Date <u>MTWTFSS</u> 05/07/23222	Spots/Week 6	Rate \$40.00						
Spots: # Ch Day Air D	ate <u>Air Time</u> Descript	ion	Start/End Time	Length Ad-	ID			Rate	Тур
4 KKOBA W 05/0	3/23 3:57 PM M-F		Зр-6р	:15 May	2023 🖃	This Weeke	end	\$40.00	NN

	-	KKOBA Th KKOBA Th	05/04/23	3:44 PM M-F 5:57 PM M-F	Зр-6р Зр-6р	:15 May 2023 - This Weekend :15 May 2023 - This Weekend	\$40.00 \$40.00	N٨
	6 5	KKOBA F KKOBA F	05/05/23 05/05/23	4:20 PM M-F 5:30 PM M-F	Зр-6р Зр-6р	:15 May 2023 - This Weekend :15 May 2023 - This Weekend	\$40.00 \$40.00	
					Total Spots	14		

DUE NET 30: 1.5% Service Fee on Credit Cards

Gross Total

\$560.00

Send Payment To:

KKOB-AM Cumulus Media- Albuquerque 3629 Momentum Place Chicago, IL 60689-5336 Billing Inquiries: cmls.ar@cumulus.com

Invoice #	BB3685239	Invoice Month	May 2023				
Invoice Date	05/07/23	Invoice Period	05/01/23 - 05/05/23				
Advertiser	Corrales Art Studio Tour						
Product	Corrales Art Studio Tour 2023						
Estimate #							

www.newsradiokkob.com

104

- Agency Commission \$84.00
 - Net Amount Due \$476.00
- Albuquerque 7.75% \$36.89
 - Amount Due \$512.89
- Invoice Balance as of 05/09/23 3:01:16 PM CT \$512.89



KRST-FM 500 4th Street NW **5th Floor** Albuquerque, NM 87102 Main: (505) 767-6700 **Billing:**

www.nashfm923krst.com

Billing Address:

Turri Consulting Attention: Deana Brady Laboreita Carryon NM 0000

Send Payment To:

KRST-FM Cumulus Media- Albuquerque 3629 Momentum Place Chicago, IL 60689-5336 Billing Inquiries: cmls.ar@cumulus.com

Property	KRST-FM							
Invoice #	BB3685261	Order #	1092681					
Invoice Date	05/07/23	Alt Order #						
Invoice Month	May 2023	Deal #						
Invoice Period	05/01/23 - 05/07/23	Flight Dates	05/01/23 - 05/07/23					
Advertiser	Corrales Art Studio	Corrales Art Studio Tour						
Product	Corrales Art Studio Tour 2023							
Estimate #								
	Account Executive	Linda Landini						
	Sales Office	Local-Albuqu	ierque NM					
	Sales Region	Local						
	Agency Code							
	Advertiser Code							
	Billing Calendar	Broadcast						
	Billing Type	Cash						
	Special Handling							
	Agency Ref							
	Advertiser Ref							
	Product 1							
	Product 2							

WO Payments Quick Pay Link: pa	ayments.wocentral.com/find
--------------------------------	----------------------------

Quick Pay Code: WHUAYDA6UX

ne	Start D	ate E	nd Da	te Desc	ription	Start/End Time	MTWTFSS	Length	Spots/ Week	Rate	Туре		
1	05/01/2	23 0	5/07/2	3 M-F		6:00 AM-8:00 PM	43333	:15	16	\$32.00	NM		
	Weeks:		art Da /01/23			Spots/Week 16	Rate \$32.00						
Spol	ts: <u>#</u>	Ch	Day	Air Date	Air Time Descrip	tion	Start/End Time	Leng	th Ad-ID			Rate	Тy
	18	KRST	M	05/01/23	8:30 AM M-F		6:00 AM-8:00 F	PM :'	5 May 2023	= :15		\$32.00	N
	2	KRST	M	05/01/23	12:40 PM M-F		6:00 AM-8:00 F	PM :'	15 May 2023	≅ :15		\$32.00	N
	1	KRST	М	05/01/23	2:08 PM M-F		6:00 AM-8:00 F	PM :	15 May 2023	≊ : 15		\$32.00	N
	3	KRST	М	05/01/23	5:11 PM M-F		6:00 AM-8:00 F	PM :	15 May 2023	- :15		\$32.00	N
	5	KRST	Tu	05/02/23	6:40 AM M-F		6:00 AM-8:00 F	PM :	15 May 2023	- :15		\$32.00	N
	17	KRST	Tu	05/02/23	7:54 AM M-F		6:00 AM-8:00 F	PM :	15 May 2023	- :15		\$32.00	N
	6	KRST	Tu	05/02/23	2:40 PM M-F		6:00 AM-8:00 F	PM :	15 May 2023	- :15		\$32.00	N
	19	KRST	w	05/03/23	7:42 AM M-F		6:00 AM-8:00 I	PM :	15 May 2023	- This Wee	ekend	\$32.00	N
	8	KRST	w	05/03/23	5:45 PM M-F		6:00 AM-8:00 F	PM :	15 May 2023	- This Wee	ekend	\$32.00	N
	9	KRST	W	05/03/23	6:41 PM M-F		6:00 AM-8:00 I	PM :	15 May 2023	- This Wee	ekend	\$32.00	N
	16	KRST	Th	05/04/23	2:08 PM M-F		6:00 AM-8:00 I	PM :	15 May 2023	- This Wee	ekend	\$32.00	N
	11	KRST	Th	05/04/23	3:09 PM M-F		6:00 AM-8:00 I	PM :	15 May 2023	- This Wee	ekend	\$32.00	h
	12	KRST		05/04/23	7:45 PM M-F		6:00 AM-8:00 I	PM :	15 May 2023	- This Wee	ekend	\$32.00	N
	14	KRST	F	05/05/23	9:53 AM M-F		6:00 AM-8:00 I	PM :	15 May 2023	- This We	ekend	\$32.00	N
	20	KRST	F	05/05/23	11:45 AM M-F		6:00 AM-8:00 1	PM :	15 May 2023	🖃 This We	ekend	\$32.00	I N
	15	KRST	F	05/05/23	4:39 PM M-F		6:00 AM-8:00	PM :	15 May 2023	- This We	ekend	\$32.00	n N
2	05/06/	/23 ()5/07/	23 Sa-3	δu	10:00 AM-12:00 P	VSS	:30	4	\$0.00	NM		
	Weeks		art Da			Spots/Week	Rate \$0.00						_
Sno	ots: #	Ch		<u>Air Date</u>	Air Time Descrip	-	Start/End Time	e Len	gth Ad-ID			Rate	T

		0;	5/01/23 05/07	12030	-	ψ0.00		
	Spots: #	Ch	Day Air Date	Air Time Description		Start/End Time	Length Ad-ID	<u>Rate</u> Typ
İ	4	. KRST	Sa 05/06/23	10:11 AM Sa-Su		10:00 AM-12:00 PM	:30 May 2023 - This Weekend	\$0.00 NI
	1	KRST	Sa 05/06/23	11:40 AM Sa-Su		10:00 AM-12:00 PM	:30 May 2023 - This Weekend	\$0.00 NI
	3	KRST	Su 05/07/23	10:14 AM Sa-Su		10:00 AM-12:00 PM	:30 May 2023 - This Weekend	\$0.00 NI
	2	KRST	Su 05/07/23	11:14 AM Sa-Su		10:00 AM-12:00 PM	:30 May 2023 - This Weekend	\$0.00 NI

92.3	Send Payment To KRST-FM Cumulus Med 3629 Moment Chicago, IL Billing Inquir	dia- Albu tum Plac 60689-53	e	Invoice # Invoice Date Advertiser Product Estimate #	-	1 rt Studio To rt Studio To	ur	Conception of the local division of the loca	May 202 05/01/23	23 3 - 05/07/2
www.nashfm923krst.com Line Start Date End D	Date Description		Start/End Time	MTWTFSS Total Spots	Length	Spots/ Week 20	Rate	Typ	90	82) • • •
DUE NET 30: 1.5	5% Service Fo	ee on C	redit Cards				Gross Tota	_		\$512.00
							y Commissio et Amount Du			\$76.80 \$435.20
						Albuquer				\$33.73
							A			

Amount Due \$468.93

Invoice Balance as of 05/09/23 3:01:15 PM CT \$468.93



KMGA-FM 500 4th Street NW **5th Floor** Albuquerque, NM 87102 Main: (505) 767-6700 **Billing:**

www.995magicfm.com

Billing Address:



Turri Consulting Attention: Deana Brady 504 Laboroita Carry La Lun, Nin 00007

WO Payments Quick Pay Link: payments.wocentral.com/find

10:42 AM Sa-Su

10:35 AM Sa-Su

Sa 05/06/23

Su 05/07/23

4

1

KMGA

KMGA

Send Payment To:

KMGA-FM **Cumulus Media- Albuquerque 3629 Momentum Place** Chicago, IL 60689-5336 Billing Inquiries: cmls.ar@cumulus.com

Property	KMGA-FM						
Invoice #	BB3685214	Order #	1092669				
Invoice Date	05/07/23	Alt Order #					
Invoice Month	May 2023	Deal #					
Invoice Period	05/01/23 - 05/07/23	Flight Dates	05/01/23 - 05/07/23				
Advertiser	Corrales Art Studio 1	Four					
Product	Corrales Art Studio Tour 2023						
Estimate #							
	Account Executive	Linda Landini					
	Sales Office	Local-Albuquerque NM					
	Sales Region	Local					
	Agency Code						
	Advertiser Code						
	Billing Calendar	Broadcast					
	Billing Type	Cash					
	Special Handling						
	Agency Ref						
	Advertiser Ref						
	Product 1						
	Product 2						

Quick Pay Code: CJCAWYALJ9

• 3

			-					Spots/			
ine Star	t Date	End Da	ate Desc	ription	Start/End Time	MTWTFSS	Length	Week	Rate	Туре	
1 05/0	1/23	05/07/2	23 M-F		5a-8p	MTWTF	:30	20	\$0.00	NM	
Wee		Start Da)5/01/2	3 05/07/	23 MTWTF	Spots/Week 20	Rate \$0.00					
Spots:			Air Date	Air Time Descrip	ition	Start/End Time		h Ad-ID	.20		<u>Rate</u> <u>1</u>
18			05/01/23	12:17 PM M-F		5a-8p		0 May 2023			\$0.00 \$0.00
2			05/01/23	2:43 PM M-F		5a-8p		0 May 2023 0 May 2023			\$0.00 \$0.00
1			05/01/23	4:44 PM M-F		5a-8p		0 May 2023 0 May 2023			\$0.00 \$0.00
3			05/01/23	7:39 PM M-F		5a-8p		0 May 2023			\$0.00 \$0.00
17			05/02/23	5:49 AM M-F		5a-8p		0 May 2023 0 May 2023			\$0.00 \$0.00
5			05/02/23	2:40 PM M-F		5a-8p					•
6			05/02/23	3:46 PM M-F		5a-8p		0 May 2023			\$0.00
4			05/02/23	5:43 PM M-F		5a-8p		0 May 2023		lined	\$0.00
8			05/03/23	5:14 AM M-F		5a-8p			- This Wee		\$0.00
7	7 KMG	A W	05/03/23	7:52 AM M-F		5a-8p		-	- This Wee		\$0.00
9) KMG	A W	05/03/23	9:39 AM M-F		5a-8p		-	This Wee		\$0.00
19			05/03/23	6:41 PM M-F		5a-8p		•	This Wee		\$0.00
11	I KMG		05/04/23	5:20 AM M-F		5a-8p			This Wee		\$0.00
10) KMG	A Th	05/04/23	6:36 AM M-F		5a-8p			- This Wee		\$0.00
1:	2 KMG	A Th	05/04/23	6:41 PM M-F		5a-8p			} ⊶ This Wee		\$0.00
2) KMG	A F	05/05/23	5:48 AM M-F		5a-8p			B - This Wee		\$0.00
1	6 KMO	iA F	05/05/23	1:19 PM M-F		5a-8p			- This Wee		\$0.00
1	5 KMG	iA F	05/05/23	7:43 PM M-F		5a-8p	:	30 May 2023	3 - This Wee	ekend	\$0.00
2 05/	06/23	05/07/	/23 Sa-	Su	10:00 AM-12:00 F	PNSS	:30	4	\$0.00	NM	
We	eks:	Start D			Spots/Week	Rate \$0.00				<u></u>	
	# Ch	05/01/2	23 05/07 Air Date	Air Time Descri	etion 4	Start/End Time	Lenc	th Ad-ID			Rate

Effective May 15, 2023, except where prohibited by law, we will impose a 2.0% administrative fee on all credit card payments.

10:00 AM-12:00 PM

10:00 AM-12:00 PN

\$0.00 NI

\$0.00 NI

:30 May 2023 - This Weekend

:30 May 2023 - This Weekend



Send Payment To: KMGA-FM Cumulus Media- Albuquerque 3629 Momentum Place Chicago, IL 60689-5336 Billing Inquiries: cmls.ar@cumulus.com

invoice #	BB3685214	Invoice Month	May 2023					
Invoice Date	05/07/23	Invoice Period	05/01/23 - 05/07/23					
Advertiser	Corrales Art Studio Tour							
Product	Corrales Art Studi	o Tour 2023						
Estimate #								

www.995magicfm.com

	Line Start I	Date End Date Desc	cription Start/End Time	MTWTFSS Lengt	Spots/ h Week	Rate Type	
850	Spots: <u>#</u> 3	Ch Day Air Date KMGA Su 05/07/23	Air Time Description 11:17 AM Sa-Su	Start/End Time Le 10:00 AM-12:00 PM	ngth Ad-ID :30 May 2023	- This Weekend	Rate Typ \$0.00 NI
104	2	KMGA Su 05/07/23	11:44 AM Sa-Su	10:00 AM-12:00 PN	:30 May 2023	- This Weekend	\$0.00 NI
104		G		Total Spots	22		

DUE NET 30: 1.5% Service Fee on Credit Cards

Albuquerque 7.75% \$0.00

Net Total

Amount Due \$0.00

\$0.00

Invoice Balance as of 05/09/23 3:01:13 PM CT \$0.00



KDRF-FM 500 4th Street NW 5th Floor Albuquerque, NM 87102 Main: (505) 767-6700 Billing:

www.ed.fm

Billing Address:

Turri Consulting Attention: Deana Brady 601 Laboreita Canyon Read La Laz, NM 60007

Send Payment To:

KDRF-FM Cumulus Media- Albuquerque 3629 Momentum Place Chicago, IL 60689-5336 Billing Inquiries: cmls.ar@cumulus.com

Property	KDRF-FM				
Invoice #	BB3685260	Order #	1092657		
Invoice Date	05/07/23	Alt Order #			
Invoice Month	May 2023	Deal #			
Involce Period	05/01/23 - 05/07/23	Flight Dates	05/01/23 - 05/07/23		
Advertiser	Corrales Art Studio	Four			
Product	Corrales Art Studio	Four 2023			
Estimate #	R.				
	Account Executive	Linda Landin	l		
	Sales Office	Local-Albuqu	ierque NM		
	Sales Region	Local			
	Agency Code				
	Advertiser Code				
	Billing Calendar	Broadcast			
	Billing Type	Cash			
	Special Handling				
	Agency Ref				
	Advertiser Ref				
	Product 1				
	Product 2				

Start D	ate E	nd Da	te Desc	ription	Start/End Time	MTWTFSS	Length	Spots/ Week	Rate	Туре	
1 05/01/	23 0	5/07/2	3 M-F		5a-8p	MTWTF	:30	20	\$0.00	NM	
Weeks		art Da /01/23			Spots/Week 20	Rate \$0.00				<u> </u>	
pots: #	Ch	Day	Air Date	Air Time Descri	ption	Start/End Time	Leng	th Ad-ID			Rate
18	KDRF	M	05/01/23	6:26 AM M-F		5a-8p	:3	0 May 2023	- :30		\$0.00
1	KDRF	М	05/01/23	6:00 PM M-F		5a-8p		0 May 2023			\$0.00
3	KDRF	Μ	05/01/23	6:30 PM M-F		5a-8p		80 May 2023			\$0.00
2	KDRF	Μ	05/01/23	7:24 PM M-F		5a-8p		30 May 2023			\$0.00
6	KDRF	Tu	05/02/23	5:22 AM M-F		5a-8p		80 May 2023			\$0.00
17	KDRF	Tu	05/02/23	7:35 AM M-F		5a-8p		30 May 2023			\$0.00
4	KDRF	Tu	05/02/23	8:28 AM M-F		5a-8p		30 May 2023			\$0.00
5	KDRF	Τú	05/02/23	2:31 PM M-F		5a-8p		30 May 2023			\$0.00
7	KDRF	W	05/03/23	5:20 AM M-F		5a-8p		30 May 2023			\$0.00
8	KDRF	W	05/03/23	7:29 AM M-F		5a-8p		30 May 2023			\$0.00
19	KDRF	W	05/03/23	10:01 AM M-F		5a-8p		30 May 2023			\$0.00
9	KDRF	W	05/03/23	12:36 PM M-F		5a-8p		30 May 2023			\$0.00
11	KDRF	Th	05/04/23	11:31 AM M-F		5a-8p		30 May 2023			\$0.00
16	KDRF	Th	05/04/23	3:30 PM M-F		5a-8p	•	30 May 2023			\$0.00
12	KDRF	Th	05/04/23	4:21 PM M-F		5a-8p	•	30 May 2023			\$0.00
10	KDRF	Th	05/04/23	5:31 PM M-F		5a-8p		30 May 2023			\$0.00
14	KDRF	F	05/05/23	5:29 AM M-F		5a-8p		30 May 2023			\$0.00
20	KDRF	F	05/05/23	1:29 PM M-F		5a-8p		30 May 2023			\$0.00
13	KDRF	F	05/05/23	6:28 PM M-F		5a-8p		30 May 2023			\$0.00
15	KDRF	F	05/05/23	7:24 PM M-F		5a-8p	•	30 May 2023	- This Wee	ekend	\$0.00

ł	Weeks:	Start Date End Date MTWTFSS Spots/Wee	Rate	
1		05/01/23 05/07/23SS	\$0.00	
	Spots: <u>#</u> Ch	Day Air Date Air Time Description	Start/End Time Length Ad-ID	Rate Tyr



Send Payment To: KDRF-FM Cumulus Media- Albuquerque 3629 Momentum Place Chicago, IL 60689-5336 Billing Inquiries: cmls.ar@cumulus.com

involce #	BB3685260	Invoice Month	May 2023
Invoice Date	05/07/23	Invoice Period	05/01/23 - 05/07/23
Advertiser	Corrales Art Studi	o Tour	·
Product	Corrales Art Studi	o Tour 2023	
Estimate #			

	www.ed.fm								Spots/				
	Line Start	Date	End Dat	te Des	cription	Start/End Time	MTWTFSS	Length	Week	Rate	Туре		
	Spots: #	Ch	Day	Air Date	Air Time Descrip	tion	Start/End Time	Leng	th Ad-ID			Rate	Тур
\$323	4	KDRF	Sa	05/06/23	10:29 AM Sa-Su		10:00 AM-12:0	0 PN ∷	30 May 2023	3 - This W	eekend	\$0.00	Nľ
	1 1	KDRF	Sa	05/06/23	11:29 AM Sa-Su		10:00 AM-12:0	0 PN ∷	30 May 2023	3 - This W	eekend	\$0.00	Nľ
104	2	KDRF	Su	05/07/23	10:23 AM Sa-Su		10:00 AM-12:0	0 PN ∷	30 May 2023	3 - This W	eekend	\$0.00	NI
	3	KDRF	Su	05/07/23	11:00 AM Sa-Su	·····	10:00 AM-12:0	0 PN :	30 May 2023	3 - This W	eekend	\$0.00	NI
							Total Spots		24				
	DUE NE	ET 30	: 1.5%	% Serv	ice Fee on C	redit Cards				Net To	otal	\$0.0	0

Albuquerque 7.75% \$0.00

Amount Due \$0.00

Invoice Balance as of 05/09/23 3:01:17 PM CT \$0.00

Effective May 15, 2023, except where prohibited by law, we will impose a 2.0% administrative fee on all credit card payments.

,

Corrales Society of Arts

Advertiser ID: 573 Amount Paid

573-00005-0000 4/30/2023 1 **Official Invoice** Date Page DETACH AND RETURN WITH PAYMENT 573-00005-0000 O 4/30/2023 1 For: Corrales Society of Arts Turri Consulting - Nusenda Purchase Order Number: 144 Mikaela Road Corrales, NM 87408 Est. Number: Co-Op: Description: Corrales Art Studio Tour CAST 2023 Salesperson: Carter, Kaline

ELECTRONIC INVOICE

Date	Day	Length			Qty	Rate	Total
4/30/2023	Sun		COMS	SANTAFE.COM CONTENT PKG			\$0.0
4/6/2023	Thu		сомѕ	SANTAFE.COM NEWSLETTER			\$150.
4/6/2023			COMS	SF CONTENT PKG			\$250.
4/30/2023			I	Agency Discount			(\$60.
4/30/2023				8.3125 Santa Fe:			\$28
					1	1	

Contact Lisa Clark at 505-310-8013 with any questions or concerns.

Contact Lisa Clark at 505-310-8013 with any questions or concerns.

Quantity	Total	\$400.00
AGENCY DISCOUT	NT	(\$60.00)
ADJUSTED GROSS	S BILLING	\$340.00
GRT		\$28.26
Total Due	gular Council Meeting	\$368.26

INVOICE



KOAT 3801 Carlisle Blvd. NE Albuquerque, NM 87107 Main: (505)884-7777 **Billing:**

www.koat.com

Billing Address:

Turri Consulting Attention: Accounts Payable 144 Mikaela Rd Corrales, NM 87048

Send Payment To:

KOAT

KOAT **PO Box 10318** Des Moines, IA 50306-0318

Property	DKOAT				
Invoice #	2401079-1	Order #	2401079		
Invoice Date	04/30/23	Alt Order #	673957		
Invoice Month	April 2023	Deal #			
Invoice Period	04/01/23 - 04/30/23	Flight Dates	04/22/23 - 05/07/23		
Advertiser	Corrales Art Studio	Four			
Product	Corrales Art Studio Tour CAST 2023 4/22/23				
Estimate #	CAST 2023				
	Account Executive	Adeline Herrera			
	Sales Office	Digital			
	Sales Region	DIGITAL A/R	2		
	Agency Code				
	Advertiser Code	223279			
	Billing Calendar Calendar				
	Billing Type Cash				
	Special Handling				
	Agency Ref				
	Advertiser Ref				
	Product 1	56374			
	Product 2				

Line Start Date E	End Date	Description	Imp. Booked	Imp. Delivered	Rate	Rate Type	Total Amount
1 04/22/23 0)4/30/23	HTV KOAT Standard Cross Platfe m ROS *AI	or 44,999	55,628	\$8.00	СРМ	\$445.02

Payment Terms 30 Days

<u>Gross Total</u>	\$445.02
Agency Commission	\$66.75
Net Amount Due	\$378.27
New Mexico Tax Rate 7.75%	\$29.32
Amount Due	\$407.59
Invoice Balance as of 06/02/23 3:51:18 PM MT	\$407.59

INVOICE



KOB 4 Broadcast Plaza SW Albuquerque, NM 87104 Main: (505)243-4411 Billing: (505)764-2510

www.kob.com

Billing Address:

Turri Consulting Attention: Jan Turri 144 Mikaela Road Corrales, NM 87048

Send Payment To: KOB PO Box 840422 Dallas, TX 75284-0422 Credit card: www.kob.com/pay

Property	КОВ						
Invoice #	448302-1	Order #	448302				
Invoice Date	04/30/23	Alt Order #					
Invoice Month	April 2023	Deal #					
Invoice Period	03/27/23 - 04/30/23	Flight Dates	04/27/23 - 05/04/23				
Advertiser	Corrales Art Studio 1						
Product	Digital Marketing						
Estimate #							
	Account Executive	Meridee Bark	ker				
	Sales Office	KOB					
	Sales Region	Local					
	Agency Code						
	Advertiser Code						
	Billing Calendar	Broadcast					
	Billing Type	Cash					
	Special Handling						
	Agency Ref						
	Advertiser Ref						
	Product 1						
	Product 2						

						Spots/			
Line Start Date	End Date	Description	Start/End Time	MTWTFSS	Length	Week	Rate	Туре	
1 04/27/23	05/04/23	Audience Extension	Various	MTWTFSS	:00	1	\$850.00	NS	
Weeks:	Start Date 04/24/23	End Date MTWTFSS 04/30/23TFSS	Spots/Week 1	<u>Rate</u> \$850.00					
Spots: <u># Ch</u>	<u>Day</u> Air	Date <u>Air Time</u> Descri	ption	Start/End Time	Leng	th Ad-ID			Rate Type
1 All	F 04	/28/23 Audier	ice Extension	Various	:C	0			\$850.00 NS
				Total Spots		1			

Payment Terms 30 Days

\$850.00	Gross Total
\$127.50	Agency Commission
\$722.50	Net Amount Due
\$55.99	07/01/22-06/30/23 7.75%
\$778.49	Amount Due



KOB 4 Broadcast Plaza SW Albuquerque, NM 87104 Main: (505)243-4411 Billing: (505)764-2510

Billing Address:

Turri Consulting
Attention: Jan Turri
144 Mikaela Road
Corrales, NM 87048

Send Payment To:

KOB PO Box 840422 Dallas, TX 75284-0422 Credit card: www.kob.com/pay

Property	KOB					
Invoice #	448302-2	Order #	448302			
Invoice Date	05/28/23	Alt Order #				
Invoice Month	May 2023	Deal #				
Invoice Period	05/01/23 - 05/04/23	Flight Dates	04/27/23 - 05/04/23			
Advertiser	Corrales Art Studio	Tour				
Product	Digital Marketing					
Estimate #						
	Account Executive	Meridee Barl	ker			
	Sales Office	КОВ				
	Sales Region	Local				
	Agency Code					
	Advertiser Code					
	Billing Calendar	Broadcast				
	Billing Type	Cash				
	Special Handling					
	Agency Ref					
	Advertiser Ref					
	Product 1					
	Product 2					

						Spots/			
Line Start Date	End Date	Description	Start/End Time	MTWTFSS	Length	Week	Rate	Туре	
1 04/27/23	05/04/23	Audience Extension	Various	MTWTFSS	:00	1	\$850.00	NS	
Weeks:	Start Date 05/01/23	End Date MTWTFSS 05/07/23 MTWT	Spots/Week 1	Rate \$850.00					
Spots: # Ch	Day Air	Date Air Time Descri	ption	Start/End Time	Leng	th Ad-ID			Rate Type
2 All	Tu 05	/02/23 Audier	ice Extension	Various	:0	0			\$850.00 NS
				Total Spots		1			-

Payment Terms 30 Days

\$850.00	Gross Total
\$127.50	Agency Commission
\$722.50	Net Amount Due
\$55.99	07/01/22-06/30/23 7.75%
\$778.49	Amount Due

We warrant that the actual broadcast information shown on this invoice was taken from the program log. Need a copy of our W-9 Taxpayer ID and Certification Form? Download it from: http://w9.hbi.com Page 1 of 1

Rio Rancho Observer

409 HWY 528 Suite 101 Rio Rancho, NM 87124

For Inquiries Please Call: (505) 892-8080

Ad Proof/Order Confirmation

Account Number 1024434

Ad Order Number 0001568315

CORRALES SOCIETY OF ARTISTS PO BOX 3717 CORRALES, NM 87048 USA

Ordered By Jan	n	Customer Phone	5055148911	Joint Ad #
Customer EMail		PO Number		
Ad Cost	\$225.00	Sales Rep	bchandler	
Tax Amount	\$0.00	Order Taker	bchandler	
Total Amount	\$225.00	To pay by Credit Card	or ACH: Click on th	ne link below or enter online
Amount Paid	\$0.00	through your broswer		
Amount Due	\$225.00	https://secu	repayment.link/a	<u>bqjournal/</u>
<u>Affidavits</u>	0			
		Pick L	Ip #	
<u>Product</u> <u>Ad Number</u> <u>Ad Type</u>	Rio Rancho Observer 0001568315-01 0 Retail Display	<u>Place</u> <u>Classi</u> Sort T	ification Olnside	
Ad Size	3 X 5.00"			

Run Date

Color

05/04/2023 05/04/2023

WYSIWYG Content

Full



ADVERTISING INVOICE I2023.00000607

10 START	STOP	11 AD #	12 14 DESCRIPTION	13 PRODUCT	15	SAU SIZE	TIMES TIMES	19 AMOUNT
onaci	0101	AD #	DEGORITION	and the second			Ron	Fund of the
5/02	5/06	53156	Corrales Society of Artists CAST 2	The Santa Fe New Mexican, Pasatiempo		2.00 x 2.69"	3	\$0.00
5/02	5/06	53156	Corrales Society of Artists CAST 2	The Santa Fe New Mexican, Pasatiempo		2.00 x 2.69"	3	\$285.00
			Тах					\$23.69
5/02	5/06	53156	Corrales Society of Artists CAST 2	The Santa Fe New Mexican, Pasatiempo		2.00 x 2.69"	3	\$0.00

								23		TOTAL AMOUNT DUE		
										\$308.69		
SALES REP/PHONE #		and the second second		ADVE	Ling-	THE REAL PROPERTY.						
Deb Meyers	1	BILLING PERIOD	6 BILLED ACCOUNT #		7	7 ADV/CLIENT #		2	AD	VERTISER/CLIENT NAME		
3/27/23-5/28/23				S29156		S2915	56	CORR	ALES SC	CIETY OF ARTISTS		
IAKE CHECKS PAY	ABLE	: TO		a Fe New Mexic PO Box 2048 nta Fe, NM 8750					-	ll be assessed a r month (18% APR)		
		v Mexican	1	PLEASE DETAC			2	RTION				
	Box		Ľ									
Santa	re, n	M 87504		3/27/23 - 5/28/23			CORRALES SOCIETY OF ARTISTS					
			23	TOTALAM	DUNT DU	E	3		TERMS	OF PAYMENT		
				\$308.6	9				Pr	ерау		
ADVERTISING INV	OICE	12023.00000607								<u></u>		
8 BILLING	ACCO	UNT NAME AND ADDRESS		9	REMITTA	NCE ADDRE	SS	4	PAGE #	5 BILLING DATE		
CORRALES	soci	ETY OF ARTISTS		Santa Fe	New M	lexican			1	06/01/2023		
144 Mikaela Rd			PO Box 2048			PO Box 2048 6 BILLED ACCOUNT NU					ED ACCOUNT NUMBER	
Corrales, NM	8704	8-6901		Santa Fe,	NM 87	7504				S29156		
				65			February	13, 202	ADVE 4 Regular	RTISER/CLIENT NUMBER Council Meeting S29156		



ADVERTISING INVOICE I2023.00000607

10 START	STOP	11 AD #	12 14 DESCRIPTION	PRODUCT	15	SAU SIZE	17 TIMES RUN	19 AMOUNT
4/30	4/30	53158	CORRALES SOCIETY OF ARTIS	The Santa Fe New Mexican		3.00 x 3.00"	1	\$65.00
			Тах					\$5.40

								23 TOTAL AMOUNT DUE
								\$70.40
SALES REP/PHONE #	24			way a service and	ADVE	ERTISER INFORMATION	N	an even menoning a negative set the set of t
Deb Meyers	1	BILLING PERIOD	6	BILLED ACCOUNT #	7	ADV/CLIENT #	2	ADVERTISER/CLIENT NAME
		3/27/23-5/28/23		S29156		S29156	c	ORRALES SOCIETY OF ARTISTS

MAKE CHECKS PAYABLE TO

Santa Fe New Mexican PO Box 2048 Santa Fe, NM 87504

Prepay

Accounts over 60 days will be assessed a finance charge of 11/2% per month (18% APR)

PLEASE DETACH AND RETURN LOWER PORTION WITH YOUR REMITTANCE

Santa Fe New Mexican PO Box 2048	1	BILLING PERIOD	2	ADVERTISER/CLIENT NAME
Santa Fe, NM 87504		3/27/23 - 5/28/23	CORR	ALES SOCIETY OF ARTISTS
	23	TOTAL AMOUNT DUE	3	TERMS OF PAYMENT
		\$70.40		Prepay

ADVERTISING INVOICE 12023.00000607

BILLING ACCOUNT NAME AND ADDRESS	9	REMITTANCE ADDRES	S	4	PAGE #	5	BILLING DATE	
CORRALES SOCIETY OF ARTISTS	Santa Fe New Mexican				1		06/01/2023	
144 Mikaela Rd	PO Box 2048		6 BILLED ACCOUNT NUMBER					
Corrales, NM 87048-6901		Santa Fe, NM 87504			S29156			
		66	February 13,	7 202			ER/CLIENT NUMBER	

New Business

•Resolution 24-07	Pg 68
•Resolution 24-08	Pg 83
•Items for Bond Sale Discussion	.Pg 103



VILLAGE OF CORRALES RESOLUTION NO. 24-07

ADOPTING A MASTER TRAILS PLAN FOR THE VILLAGE OF CORRALES

WHEREAS, 2009 Village of Corrales Comprehensive Plan provided guidance for the Corrales Trails Master plan; and

WHEREAS, a Master Trails Plan was prepared for the Village in 2009 by Resource Technology Inc; and

WHEREAS, a task force was appointed in 2016 to update the Master Trails Plan that will be kept and hereby renamed as the Master Trails Handbook; and

WHEREAS, plans and approvals for several Village projects, including lighted crosswalks and the Pedestrian Access Route (PAR) along Corrales Road, require an updated and adopted Master Trails Plan be included in the application; and

WHEREAS, members of the Bicycle and Pedestrian Advisory Commission, the Equestrian Advisory Commission, and non-profit organization CHAMP have volunteered to update the Master Trails Plan and have completed a document included as attachment A;

NOW, THEREFORE, BE IT RESOLVED BY THE GOVERNING BODY OF THE VILLAGE OF CORRALES THAT: The "Master Trails Plan" presented to the Governing Body in conjunction with this Resolution are hereby adopted and shall take immediate effect.

PASSED, APPROVED, AND ADOPTED by the Governing Body of the Village of Corrales, New Mexico, this 13th day of February 2024.

APPROVED:

James F. Fahey, Jr, MD, Mayor

ATTEST:

Melanie L. Romero, Village Clerk

Corrales Trails Master Plan

Updated January 2024 Adopted by Resolution 24-xx February xx, 2024

Existing Trails Facilities	Page 3
Planning Framework	Page 4
Trail Connections to Adjacent Communities	Page 7
Opportunities and Constraints	Page 8
List of Potential Trails	Page 10
Мар	Page 14

2024 Master Trails Plan Committee

The following people were instrumental in the creation of this plan:

Michael Chavez, Public Works Director Chris Allen, Co-Chair of the Corrales Bicycle and Pedestrian Advisory Commission Janet Blair, Co-Chair of the Corrales Equestrian Advisory Commission Andrew Burr, Corrales Equestrian Advisory Commission Patty Carroll, Co-Chair of the Corrales Equestrian Advisory Commission Patti Flanagan, President of C.H.A.M.P. (Corrales Horse & Mule People) Kaitlin Robinson, Corrales Equestrian Advisory Commission and C.H.A.M.P. Curt Scribner, C.H.A.M.P. Dayton Voorhees, Co-Chair of the Corrales Bicycle and Pedestrian Advisory Commission Melanie Romero, Village Clerk

This plan is based on the 2009 Corrales Trails Master Plan, Updated in 2016. The 2009 Plan will be renamed the Corrales Trails Guidebook, as it has information valuable to the Village. However, this update was intended to be a more user-friendly document for the public and gives clear directions on existing and planned trails in the Village. This plan can be viewed on the Village website at: https://www.corrales-nm.org/bc-bpac/page/trails-master-plan.

2

EXISTING TRAILS FACILITIES

Although no formal trail system exists in Corrales, the Village has many existing informal routes that are well-used by equestrians, pedestrians, bicyclists, commuters, and recreationists alike. Many of these, however, occur at least partially on privately owned land and/or involve crossing private access points.



The Village of Corrales shares a six-mile-long border with the Rio Grande Bosque. This border is defined by the MRGCD's Corrales Riverside Drain, as well as the Army Corps of Engineer's flood-protection levee. This stretch of the Bosque has been designated the Corrales Bosque Preserve, and one of the management objectives of the Preserve is to prohibit any paved trails and organized activities within the Preserve. Many informal single-track trails have been created in the bosque, which will not be addressed in the scope of this project. A Habitat Management Plan has been developed to monitor the human impacts and help limit the creation of additional trails in that sensitive habitat.

In addition to these off-street travel routes, Corrales' citizens utilize the Village's streets and street shoulders for non-motorized transportation and recreation. However, this does not necessarily provide extra space or other safety measures for bicyclists. Many of these routes require crossings at the dangerous, high-traffic roadways of Corrales Road and Loma Larga. Citizens have described these routes as intimidating, frightening, and unsuitable for children riding alone. Some newer subdivisions include planned trail sections within the public road right-of-way, and trail easements connecting to adjacent natural features. Most of these trails are not evident on the ground.

Corrales Road (NM 448) began life as Highway 46 in 1917; one of the original roadways brought into the State highway system after New Mexico achieved statehood in 1912. It was a two-track dirt lane that eventually became paved as a two-lane roadway, as it exists today. Because the Highway Department (now NMDOT) acquired it as an existing roadway, there was never a formal acquisition of right-of-way as is now standard procedure. The existing roadway is defined as a prescriptive easement, which only includes the roadway between the edge of pavement (with maybe one to two feet outside of

71

pavement for maintenance purposes.) The unimproved shoulder that exists between the edge of pavement and the various walls and fences of the private properties adjacent to the road in the past was a form of "no man's land." Because of that, many homeowners claimed this land as their own, and placed walls, fences, and other structures upon the prescriptive easement.

As of January 2015, NMDOT completed a boundary survey of the entire length of Hwy. 448. The boundary of the Right-of-Way (ROW) was determined using the legal descriptions of each parcel of property adjacent to the roadway. NMDOT now claims as ROW all land between the fronting property boundaries. Since many landowners have, over the years, placed structures in what is now the ROW there are many encroachments, from a few inches to 15 feet or more.

Corrales MainStreet has recommended placing a five-foot-wide pathway within the NMDOT ROW through the business district from Jones to Corrales Elementary. Since the ROW is not wide enough on one side of the road it will have to go from one side to the other several times. In several places there is not enough width to place the pathway on either side. The map on page 13 reflects this recommendation.

Several committees, including the Bicycle and Pedestrian Advisory Commission and the Equestrian Advisory Commission, have requested installation of lighted crosswalks across Corrales Road, including at Cabezon, Priestly, Via Oreada, Kings Road, and Romero.

In sum, while the Village has many actively used existing routes, these amenities would be greatly enhanced by officially legitimizing and protecting use of private facilities and by improving safety, visibility, and awareness.

PLANNING FRAMEWORK

This section provides a summary of existing policy, code, ordinance, resolutions, planning documents, and maps, which relate to the development of a Trail Master Plan for the Village of Corrales. These plans and legislation will guide the vision and development of a Village-wide trail system, as well as implementing the goals of higher-ranking plans.

THE VILLAGE OF CORRALES 2009 COMPREHENSIVE PLAN

The Village of Corrales 2009 Comprehensive Plan provides authorization and guidance for the Corrales Trails Master Plan. This Comprehensive Plan recognizes the value of an integrated multi-use trail system in preserving the unique rural character of the Village and in enhancing quality of life for Corrales' citizens. Specifically, the Comprehensive Plan

4

72

calls for the development of safe, well-marked trails for walking, bicycling and equestrian use to provide linkages between existing trails within and adjacent to the Village. The Plan identifies strong community support for continuing to allow non-motorized access to the Bosque, recording and protecting easements for trails throughout the Village, and educating community members about the safe use of trails through mapping, signage, and other programs.

CORRALES VILLAGE CODE

In October 2007, the Village of Corrales adopted a Code of Ordinances that compiled, consolidated, and replaced all previous ordinances. Relevant sections include the following:

Chapter 11: Corrales Bosque Preserve

The Preserve is established as a protected area for wildlife and plants, which includes the Rio Grande, adjacent bosque on the west side of the river, and adjacent MRGCD drains (Corrales Riverside Drain) and Sandoval Lateral. Certain activities are restricted, including smoking, organized activities, hunting, and camping.

Chapter 18: Land Use

Zoning regulations have been adopted for the Village of Corrales to guide development and provide growth management. Section 18-81 states: "Trails will be required and constructed within the right-of-way or easement for all streets constructed in the Village. The minimum trail width for streets having a street width of forty (40) feet or more will be five (5) feet on both sides of the constructed roadway, or ten (10) feet on one side. The minimum trail width for streets having a street width of less than forty (40) feet will be five (5) feet on at least one side of the roadway." This section of Village code includes guidance on how these trails should be constructed. These provisions became effective as of October 2007.

Chapter 26: Parks and Recreation

This chapter establishes a Parks and Recreation Commission to advise the Governing Body. Trails are not specifically included in the oversight of the parks and recreation (Department or Commission); however, "open public space areas" are included in their purview.

Chapter 31: Streets, Sidewalks and Other Public Spaces

Any construction in streets or other public space requires an excavation and barricade permit. The permit is issued by the Village Administration after a plan review.

Chapter 34: Traffic and Vehicles

The Village of Corrales adopted by reference the New Mexico Uniform Traffic Code. There is the provision that "In the Village of Corrales the driver of a vehicle shall yield the right-of-way, slowing down or stopping if need be to so yield, to a pedestrian crossing the roadway within a crosswalk when the pedestrian is upon the half of the roadway upon which the vehicle is traveling, or when the pedestrian is approaching so closely from the opposite half of the roadway as to be in danger." For equestrians, the driver must yield "regardless of which half of the roadway the equestrian or any animal in the control of the equestrian may be upon or may be approaching" and to stop a sufficient distance from the equestrian to avoid frightening the animal.

Village of Corrales Ordinance 11-012

Requires that a motorist pass a bicyclist no closer than three feet.

Village of Corrales Ordinance 15-04.

In 2015, chapter 31 of the Code of Ordinances of the Village of Corrales was amended by addition of Article II providing that the public streets, rights of way, sidewalks, trails, pathways and other public places of the Village must be kept free of obstructions or impediments that may interfere with their appropriate use and provide for the free and unimpeded passage of vehicles, equestrians and pedestrians. The ordinance allows for fines and/or injunctive relief.

VILLAGE OF CORRALES RESOLUTION NO. 96-14, 1996

This Resolution supports the development of a Trails/Bikeway Program for Loma Larga. This was implemented as bike lanes which were included with the roadway improvements for Loma Larga. Additionally, the Village "supports and commits to establishing and recording a Trails/Bikeways multi-use trail as part of the Loma Larga Road Project with the intent that this trail be posted and entered on the MRCOG Albuquerque Metro Trails Master Plan." The preliminary design included a mixed-use trail west of Loma Larga; however, the trail was not included in the final design, due to right-of-way constraints.

VILLAGE OF CORRALES RESOLUTION NO. 03-6, 2003

This Resolution, passed in February 2003, provided for the establishment of a Bicycle-Pedestrian Advisory Commission to advise the Village of Corrales Governing Body on the development of, and acquisition of funding for, bicycle and pedestrian transportation facilities.

VILLAGE OF CORRALES RESOLUTION NO. 04-35, 2004

This Resolution, passed in October 2004, provided for the establishment of an Equestrian Advisory Commission to advise the Village of Corrales Governing Body on ways to encourage preservation of equestrian trails and lifestyle. They were also tasked with assisting the Village in the acquisition of funding for trails and safety education, as well as the development of designated paths, routes, and trails.

VILLAGE OF CORRALES FAR NORTHWEST SECTOR PLAN

Ordinance Nos. 342, 344, 345, 347, 365, 385, 386

Ordinance 342 amends the Northwest Sector Plan (Ord. 243) and incorporates the Far Northwest Sector Plan (FNWSP). The FNWSP addresses several topics which apply to trails, including: vehicular circulation, recreation and open space, zoning, road design guidelines, and transportation objectives. The FNWSP identifies Village-owned Open Space lands adjacent to Los Montoyas Arroyo, which will remain in a natural state to protect wildlife and vegetation and provide recreational opportunities for area residents. The public lands "shall be used for open space and recreational trails where possible." The Road Design Guidelines include a provision for recreational trails within the road ROW for all north/south corridors within the Far Northwest Sector, which covers the area north of Angel Rd. and west of Loma Larga Rd.

TRAIL CONNECTIONS TO ADJACENT COMMUNITIES

RIO RANCHO

The City of Rio Rancho shares approximately five miles of border with the Village of Corrales, the Village has only three main existing points of connection to the streets and trails of Rio Rancho. Corrales residents can enter Rio Rancho on Meadowlark Rd, access A (Don Julio Road) at Highway 528, or at the northern end of Corrales Rd. (NM 448). Although these facilities are designated bike routes, both roads carry relatively heavy volumes of traffic. The 2022 average weekday traffic volume was 16,741 vehicles for Corrales Road and 4,829 vehicles for Meadowlark Rd. For comparison, the commercial core of Corrales Rd. carries 12,190 vehicles per weekday, and the northern portion of Loma Larga Rd. carries 3,398 vehicles per weekday. Meadowlark Rd. is designated to receive bicycle lanes in the MRCOG 2030 Long Range Bikeway System Map.

In addition to these two main access routes, there are several unofficial or neighborhood connections from Corrales to Rio Rancho. There is a pedestrian access gate at the northern terminus of Calle Contenta. This provides access to a new paved trail in Rio Rancho that runs parallel to the Dulcelina Curtis Channel. Several east-west roadways in the Village also have social trails (unofficial trails crossing public or private property) that connect

Corrales to Rio Rancho's Thompson Fence Line Trail, including extensions of Ashley Lane, Windover Road, and Morning Sun Trail.

A settlement was reached in 2004 with the Angel Road easement and Rio Rancho boundary. It included an agreement by Curb Inc. to extinguish the Angel Road easement, close off Angel Road with a wall at the Rio Rancho boundary, build a cul de sac as the west end of Angel Road in Corrales and construct a hammer-head turn-around at the end of Camino de la Tierra, while maintaining access to all existing homes served by Angel Road.

ALBUQUERQUE

There are two main linkages to the City of Albuquerque at the south end of Corrales: Corrales Rd. and Loma Larga Rd. Corrales Road (NM 448) is designated as a future bicycle route, and in Albuquerque, where it becomes Coors Blvd. (also NM 448) it is designated to receive bicycle lanes, according to the MRCOG 2030 Long Range Bikeway System Map. Loma Larga (Ellison) currently has bicycle lanes which connect to Alameda Blvd.

OPPORTUNITIES AND CONSTRAINTS

CHALLENGES

There are a number of real, but not insurmountable, challenges to the implementation of trails in the Village of Corrales. Some of the typical challenges are listed and described below.

LACK OF ADEQUATE PUBLIC RIGHT OF WAY ON CORRALES ROAD

With the publishing of NMDOT Boundary Survey the right of way is now defined. However, there is little room left over for roadside amenities, leaving pedestrians and bicyclists to fend for themselves. In several locations, existing buildings sit only a few feet from the edge of the driving lane. The situation is made worse by the fact that almost no definition of ingress/egress points (i.e. driveways) exists, resulting in vehicles moving at will from the roadway onto adjacent properties and back. This means that pedestrians/bicyclists could encounter vehicular cross traffic at almost any point along the roadway.

ENCROACHMENT ON THE RIGHT OF WAY

With the major exception noted above, many of the Village's roads have been platted with an ample right-of-way ranging from 35' to 50' in width, while only a 20' to 25' width is required for driving lanes. In several instances, this extra space was planned as a dedicated trail corridor. However, in practice, this space has commonly been appropriated for private

landscaping, mailboxes, walls, fences, and drainage ditches. Roadway pavement has also been centered in the right-of-way, leaving two thin strips of land on either side, rather than being shifted to one side to leave a single wide swath of land for trail development.

UTILITIES & PUBLIC SERVICES IN THE RIGHT OF WAY

In several cases, power poles and electrical boxes present obstacles or obstructions on roadway shoulders that otherwise have good potential for development as trails. Depending on specific licensing/right of way agreements with the respective utilities, it may be possible to have these relocated at the utility's expense rather than at the Village's.

MANY DRIVEWAY CROSSINGS

Most of the Village's roadways have private residential driveway access from each individual lot. The number of driveway crossings along each route presents safety and maintenance challenges for trails constructed along the roadway shoulder.

HIGH-TRAFFIC-VOLUME ROADWAY CROSSINGS

There is a distinct lack of east-west connections throughout the Village. Several east-west roadways present possible routes, but nearly all are faced with the challenge of high-volume and high-speed vehicle traffic crossings at Loma Larga and Corrales Road.

NEED FOR ROADWAY DRAINAGE

In keeping with (and in some ways defining) the rural character sought by many Village residents, roadway runoff is often collected in and conducted through ditches alongside the road. This presents a challenge for the construction of a trail alongside those roads. On particularly narrow roadways, the installation of curb and gutter would allow for trail construction on roadway shoulders but may face public opposition due to both the cost and the change of character.

EROSION AND SEDIMENT BUILD-UP

Linked to the storm water drainage issues mentioned above, large quantities of sand and sediment are often washed down from the escarpment along east-west roadways during storm events, causing road blockages and maintenance concerns for Village staff. This sediment build-up is generally scraped off of the road and piled on the shoulders to clear the roadway. With an active, dedicated trail alongside the road, these clean-up practices would have to be revised and maintenance would also expand to include the clean-up of the trail.

STEEP SHOULDERS

Some of the Village's roadways, particularly to the west of Loma Larga, have steep side slopes on the roadway shoulders that would require substantial re-grading and soil retention to locate a trail in the roadway corridor.

STEEP CONNECTIONS TO WEST

Connections from the Village to the Thompson Fence Line Trail and Rio Rancho to the west are complicated in many cases by steep grades west of Loma Larga. In some cases, platted road corridors are too steep to build roads (or trails), while in other cases even the roads themselves exceed recommended maximum grades for trail development.

PRIVATE PROPERTY

In many instances throughout the Village, access points to the Bosque and to the Thompson Fence Line Trail in Rio Rancho require the crossing of private property. In some cases, this use has traditionally been open to all; in others it is a privilege reserved for friends and neighbors; while in others still, it is expressly prohibited. However, more and more of these opportunities for connectivity are being lost as subdivision and development change the face of the Village. At certain key points, easements must be acquired from property owners, either through donation or purchase, in order to create trail 'loops', rather than just trail 'segments' that do not connect or lead to desired destinations.

	LENGTH	LENGTH		
NAME	(FT)	(MI)	EXISTING	OWNERSHIP
Academy Rd	2,079	0.4	NO	Public ROW
Camino Todos los Santos	896	0.2	YES	Public ROW
				NMDOT
Corrales Rd (NM448)	32,696	6.2	NO	Facility
Loma Larga Rd	27,078	5.1	YES	Public ROW
Old Church Rd.	2,562	0.5	NO	Public ROW
West Meadowlark Ln.	8,211	1.6	NO	Public ROW

DETAILED LIST OF POTENTIAL TRAILS

NAME	LENGTH (FT)	LENGTH (MI)	EXISTING	OWNERSHIP
Arroyo de los Montoyas	7,673	1.5	NO	SSCAFCA
				Facility
Calle Contenta	5,495	1	NO	Public ROW
Corrales Rd. (NM448)	9,460	1.8	NO	NMDOT
				Facility
Thompson Fence line	12,913	2.4	YES	Public ROW
Thompson Fence Line Extension	7,249	1.4	NO	Private
				Property

NAME	LENGTH (FT)	LENGTH (MI)	EXISTING	OWNERSHIP				
Albino Rd	2,704	0.5	NO	Public ROW				
Anya Rd	700	0.1	NO	Public ROW				
Applewood Rd.	4,194	0.8	NO	Public ROW				
Arroyo de los Montoyas	7,673	1.5	NO	SSCAFCA Facility				
August Mader Rd	1,308	0.2	NO	Public ROW				
Bessom Ln.	1,255	0.2	NO	Private Road				
Bosque Acres Rd.	2,668	0.5	NO	Public ROW				
C de Baca Rd	1,409	0.3	NO	Public ROW				
Calle Blanca, North	1,840	0.3	NO	Public ROW				
Calle Blanca, South	1,718	0.3	NO	Public ROW				
Camino Campo	2,822	0.5	NO	Public ROW				
Camino de la Tierra	8,364	1.6	NO	Public ROW				
Camino de las Brisas	2,475	0.5	NO	Public ROW				
Coronado Rd.	8,929	1.7	NO	Public ROW				
Coyote Canta Rd	606	0.1	NO	Public ROW				
Don Julio Rd.	1,911	0.4	YES	Public ROW				
East Ella Dr.	3,130	0.6	NO	Public ROW				
Griego Rd.	539	0.1	NO	Public ROW				
Jacob Ct.	302	0.1	NO	Public ROW				
Kjersti Ct.	599	0.1	NO	Public ROW				
Mariquita Rd	4,678	0.9	NO	Public ROW + Easement				
Mission Valley Rd.	4,424	0.8	NO	Public ROW				
Paseo Tomas Montoya	5,068	1	NO	SSCAFCA Facility				
Perea Rd.	669	0.1	NO	Private Road				
Quirks Ln.	708	0.1	NO	Public ROW				
Sagebrush Dr.	10,287	1.9	NO	Public ROW				
Sego Ln	1,391	0.3	NO	Private ROW				
Teresita Ct	287	0.1	NO	Public ROW				
Tierra de Corrales Rd	2,139	0.4	NO	Public ROW				
Todos Juntos Rd	4,607	0.9	NO	Public ROW				
Via Oreada	939	0.2	NO	Public ROW				
West Ella Dr., Central Corrales	6,854	1.3	NO	Public ROW				
West Ella Dr., Western Corrales	2,955	0.6	NO	Public ROW				

DETAILED LIST OF EXISTING TRAIL EASEMENTS (May not be comprehensive)

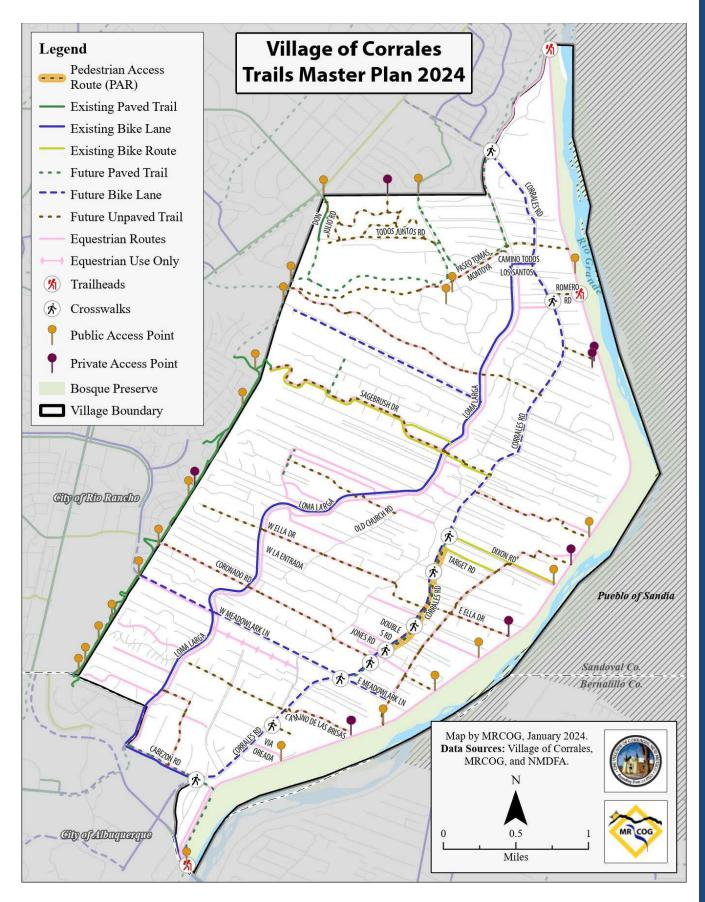
NAME	EXISTING	PRIVATE	OWNERSHIP
Kjersti Ct	Existing	Public	Public Easement
Jacob Ct	Existing	Public	Public Easement
Todos Juntos Rd	Existing	Public	Public ROW
Don Julio Rd	Existing	Public	Public ROW
August Mader Rd.	Existing	Public	Public ROW
Albino Rd	Existing	Public	Public ROW
C de Baca	Existing	Public	Public ROW
Tierra de Corrales Rd	Existing	Public	Public ROW
Coyote Canta Rd	Existing	Public	Public ROW
Teresita Ct	Existing	Public	Public ROW
Chimaja Rd	Existing	PRIVATE	Public Access Status Unknown
Bessom Ln	Existing	PRIVATE	Public Access Status Unknown
Camino de las Brisas	Existing	PRIVATE	Private Easement
Camino de las Brisas	Existing	Public	Public ROW
Hop Tree Tr.	Existing	Public	Public Easement
Sego Ln.	Existing	Public	Public Easement
Rancho Alondra Rd.	Existing	Private	Public Easement
Paseo de Dulcelina	Existing	PRIVATE	Private Easement
Paseo Tomas			
Montoya	Existing	Public	Public ROW
Loma Larga	Existing	Public	Public ROW
Anya Rd.	Existing	Public	Public Easement
East Ella Rd.	Existing	PRIVATE	Unknown Type of Easement
Dorothy			
Smith/Rhythm's Way	Existing	Public	Easement

DETAILED LIST OF EXISTING TRAIL ACCESS POINTS (May not be comprehensive)

			•
NAME	EXISTING	PRIVATE	OWNERSHIP
West Meadowlark Ln	Existing	Public	Public ROW
Cottonwood Rd	Existing	Public	Public ROW
Camino Hermosa	Existing	Public	Public ROW
Coronado Road	Existing	Public	Public ROW
Sagebrush	Future	Public	Public ROW
Camino de la Tierra	Existing	Public	Public ROW
Arroyo de los Montoyas	Existing	Public	Public ROW
Calle Contenta	Existing	Public	Public ROW
Dixon Rd	Existing	Public	Public ROW
Ella Dr., East	Existing	Public	Unknown Type of Easement
Ella Dr., West	Existing	Public	Public ROW
East la Entrada	Existing	Public	Public ROW
Andrews Ln / Corrales Interior			
Drain	Existing	Public	Public ROW

February 13, 2024 Regular Council Meeting

Via Oreada	Existing	Public	Public ROW
Camino Bajada	Existing	Public	Public ROW
Kjersti Ct	Existing	Public	Public Trail Easement
Jacob Ct	Existing	Public	Public Trail Easement
Camino de las Brisas	Existing	Private	Private Access Easement
Sego Ln	Existing	Private	Private Trail Easement
Rancho Alondra Rd	Existing	Private	Public Trail Easement
Chimaja Rd	Existing	PRIVATE	Public Access Status Unknown
Paseo de Dulcelina	Existing	PRIVATE	Private Trail Access
Bosque Acres	Existing	Public	Public ROW
Mariquita Ln South	Existing	Public	Public Trail Easement
Sanchez Rd	Existing	PRIVATE	Public Access Unknown
Coyote Canta Rd.	FUTURE	PRIVATE	Not Publicly Platted
Cabezon Channel	Existing	Public	Private Drainage Easement





VILLAGE OF CORRALES STATE OF NEW MEXICO

RESOLUTION NO. 24-08

DIRECTING THE PUBLICATION OF A NOTICE OF MEETING AND INTENT TO CONSIDER ADOPTION OF ORDINANCE 24-02, AN ORDINANCE REPEALING SECTION 2-60 OF THE VILLAGE CODE, REGARDING RULES OF PROCEDURE FOR GOVERNING BODY MEETINGS.

WHEREAS, the Village Council of the Village of Corrales (the "Governing Body") met upon notice of meeting duly published, in the Village Council Chambers (4324 Corrales Road, Corrales, NM 87048), on February 13th, 2024, at 6:30 p.m. as required by law; and

WHEREAS, the Governing Body has considered a first reading of Ordinance 24-02 at a duly called meeting on February 13th, 2024, and intends to consider a second reading and final approval of the Amendments at a duly called regular meeting on March 12th, 2024, at 6:30 p.m.; and

WHEREAS, NMSA 1978, Section 3-17-3 (1973) provides that "[n]otice by publication of the title and subject matter of any ordinance proposed for adoption by the governing body of any municipality must take place at least two weeks prior to consideration of final action upon the ordinance in open session of the governing body ... [and] [n]otice of the proposed ordinance shall be published one time as a legal advertisement in a newspaper of general circulation in the municipality . . . [and] [c]opies of a proposed ordinance shall be available to interested persons during normal and regular business hours of the municipal clerk upon request and payment of a reasonable charge beginning with the date of publication and continuing to the date of consideration by the municipality's elected commission."

NOW THEREFORE BE IT RESOLVED BY THE VILLAGE COUNCIL, THE GOVERNING BODY OF THE VILLAGE OF CORRALES, NEW MEXICO:

Section 1. All action not inconsistent with this resolution (the "Resolution") heretofore taken by the Governing Body of the Governmental Unit, and the officers, employees, and agents of the Governing Body, directed toward the authorization of this Resolution be, and the same is hereby ratified, approved and confirmed.

Section 2. The publication, in accordance with Section 3-17-3, in *The Albuquerque Journal*, a newspaper of general circulation within the Village, or any other newspaper of general circulation within the Village in which such publication is required by law or ordinance, of the following notice at least two weeks prior to the meeting at which the Governing Body of the Village will consider the Ordinance, is hereby authorized.

[Form of Notice]

Village of Corrales, New Mexico Notice of Meeting and Intent to Consider Adoption of Ordinance

The Village Council of the Village of Corrales, New Mexico, hereby gives notice of a Regular Village Council meeting for Tuesday, March 12, 2024, at 6:30 PM. This will be an inperson meeting located at 4324 Corrales Road, Corrales, NM 87048 with Zoom participation available, meeting ID: 870 9047 2821, passcode: 099572. At such meeting, the Village Council will hold a public hearing concerning, and will consider for adoption, the proposed ordinance (the "Ordinance") described below. Complete copies of the proposed Ordinance are available for public inspection during the normal and regular business hours of the Village Clerk (mromero@corrales-nm.org), located at 4324 Corrales Road, in Corrales, New Mexico 87048.

The title (subject to amendment or substitution) of the proposed Ordinance is:

VILLAGE OF CORRALES

ORDINANCE NO. 24-02

AN ORDINANCE REPEALING SECTION 2-60 OF THE VILLAGE CODE REGARDING RULES OF PROCEDURE FOR GOVERNING BODY MEETINGS.

A general summary of the subject matter of the Ordinance is contained in its title. This Notice constitutes compliance with NMSA 1978, Section 3-17-3 (1973).

THE VILLAGE COUNCIL OF THE VILLAGE OF CORRALES, NEW MEXICO

James F. Fahey, Jr, MD, Mayor

By: <u>/s/ Melanie</u> <u>Romero</u> Melanie Romero, Village Clerk

[End of Form of Notice]

Section 3. The Ordinance shall be filed with the Village Clerk and shall be considered by the Village Council at a regular meeting of the Village Council on March 12, 2024, at 6:30 p.m., or as soon thereafter as the matter may be heard in the Village Council Chambers (4324 Corrales Road, Corrales, NM 87048).

Section 4. If any section, paragraph, clause, or provision of this Resolution shall for any reason be held invalid or unenforceable, the invalidity or unenforceability of such section, paragraph, clause, or provision shall not affect any of the remaining provisions of this Resolution.

Section 5. All acts, orders and resolutions of the Village Council, and parts thereof, inconsistent with this Resolution be, and the same hereby are, repealed to the extent only of such inconsistency. This repealer shall not be construed to revive any act, order or resolution, or part thereof, heretofore repealed.

Section 6. This Resolution shall be in full force and effect upon its passage and approval.

PASSED, APPROVED AND ADOPTED THIS 13th day of February, 2024.

VILLAGE OF CORRALES, NEW MEXICO

James F. Fahey, Jr., MD, Mayor

Rick Miera, Councilor, District 1

Bill Woldman, Councilor, District 2

Mel Knight, Councilor, District 3

John P. Alsobrook, II, Councilor, District 4

Zachary Burkett, Councilor, District 5

Stuart Murray, Councilor, District 6

ATTEST:

Melanie L. Romero Village Clerk



VILLAGE OF CORRALES

ORDINANCE NO. 24-XXX

AN ORDINANCE REPEALING SECTION 2-60 OF THE VILLAGE CODE REGARDING RULES OF PROCEDURE FOR GOVERNING BODY MEETINGS.

WHEREAS, the Governing Body has considered new rules of procedure to be adopted by Resolution of even date herewith; and

WHEREAS, said rules of procedure are intended to replace the provisions of Section 2-60 of the Village Code of Ordinances;

NOW, THEREFORE, BE IT ORDAINED by the Village Council, the governing body of the Village of Corrales, that:

Section 1. Repeal of Section 2-60.

Section 2-60 of the Village Code, entitled "Meetings," is hereby repealed.

<u>SEVERABILITY CLAUSE</u>: Should any section, paragraph, clause or provision of this Ordinance be held to be invalid or unenforceable for any reason, the invalidity or unenforceability of such section, paragraph, clause or provision shall not affect any of the remaining provisions of this Ordinance. The Governing Body of the Village of Corrales hereby declares that it would have passed this Ordinance and each section, subsection, sentence, clause, word or phrase thereof irrespective of any one or more sections, subsections, sentences, clauses, words or phrases being declared unconstitutional or otherwise invalid.

<u>COMPILING CLAUSE</u>: This Ordinance shall be incorporated in and compiled as a part of the Code of Ordinances of the Village of Corrales, as provided herein.

<u>EFFECTIVE DATE AND PUBLICATION</u>: This Ordinance shall become effective and be in full force and effect from and after its passage, publication and posting, according to law.

PASSED, APPROVED AND ADOPTED by the Governing Body of the Village of Corrales, New Mexico, this **xx** day of **xxxxxxxxx**, 2024.

APPROVED:

James F. Fahey, Mayor

ATTEST:

Melanie L. Romero, Village Clerk



Village of Corrales

Governing Body Rules of Procedure

Adopted: Month xx, 2024

By Resolution 24-xx

Table of Contents

Article I - General Provisions

- 1.1 Meetings
- 1.2 Attendance
- 1.3 Duties of the Mayor
- 1.4 Councilor's Responsibilities
- 1.5 Adopted Rules
- 1.6 Supplemental Legal Opinions

Article II – Procedures

2.1 Preparation and Distribution of Agenda

- 2.2 Minutes
- 2.3 Order of Business
- 2.4 Ordinances and Resolutions
- 2.5 Approvals
- 2.6 Motions
- 2.7 Postponement of Action
- 2.8 Appeal a decision of the Mayor
- 2.9 Amendments

Article III – Rules of Order

- 3.1 Rules of Debate
- 3.2 Rules of Voting
- 3.3 Decorum
- 3.4 Appeal Hearing Procedures

Article I General Provisions

NMSA 1978 §3-12-3 grants the Governing Body of a municipality having a Mayor-Council form of government the power to determine the rules of its own proceedings.

1.1 Meetings

- A. The Governing Body shall hold regular meetings in accordance with the Open Meetings Act, NMSA, 1978, §10-15-1 et. seq., and will approve an annual Open Meetings Act Resolution in December of each year to set dates for all meetings for the following year. All regular meetings shall be held in the Village Council Chambers located at 4324 Corrales Road, Corrales, NM 87048 unless otherwise specified on the meeting agenda.
- B. Notice of meetings shall be posted at the following locations in the Village no later than 72 hours prior to the meeting date:
 - 1. Village Hall Lobby
 - 2. Village Hall marquee
 - 3. Corrales Senior Center
 - 4. Corrales Recreation Center
 - 5. Corrales Library
 - 6. Corrales Main Fire Station
- C. Special meetings may be called by the mayor or by a majority of the members of the Governing Body. Notice of such meetings shall be posted 72 hours in advance of the meeting date, just as a regular meeting would be.
- D. All binding actions of the Governing Body shall be taken at regular meetings, special meetings, or emergency meetings.
- E. The Governing Body may recess and reconvene a meeting to a subsequent date provided that prior to recessing, the mayor specifies the date, time, and place for continuation, and promptly causes posting of notice of the date, time, and place for the reconvened meeting at such places designated by Section 1.1.B of these rules. Only matters appearing on the agenda of the original meeting may be discussed at the reconvened meeting.
- F. Work sessions or work study meetings may be held for the purpose of examining issues, but no official action may be taken. Non-mandatory work sessions are limited to no more than two hours in length. Public input will be allowed only at the discretion of the mayor. There shall be no more than three items on the agenda for these meetings.
- G. Town Hall meetings may be held to gather public input on various topics or projects. These meetings will follow the same basic agenda format as a regular

meeting or work study but will typically have one item of business followed by public comment on that topic. No votes or decisions will be made by the governing body at the town hall meeting, but information gathered at these sessions can be used to inform the governing body to make a decision at the next regularly scheduled meeting, or at a time that is announced during the town hall meeting.

1.2 Attendance

- A. Members of the Governing Body are expected to attend all scheduled meetings and shall make every effort to attend all special meetings. If a councilor will be unable to attend a meeting, they shall notify the Mayor and Village Clerk in writing of their absence.
- B. In accordance with the Open Meetings Act, NMSA 1978, § 10-15-1C, members of the Governing Body may participate in meetings by telephone or video conference or other similar communications facility by means of which all persons participating in the meeting can hear each other, when it is otherwise difficult or impossible to attend the meeting in person.

1.3 Duties of the Mayor

- A. The Mayor shall possess the powers and perform the following duties:
 - 1. Preserve order and decorum and have general direction of the Council Chambers.
 - 2. Announce the business before the body in the order in which it is to be acted upon.
 - 3. Recognize the speakers entitled to the floor and guide and direct the proceedings of the body.
 - 4. Call for public input on agenda items.
 - 5. Decide all points of order, subject to appeal, unless the mayor prefers to submit the question to the decision of the Governing Body.
 - 6. Put to vote all questions which are regularly moved or otherwise arise during the proceedings.
 - 7. Work with the Village Clerk and Village Administrator to prepare Governing Body agendas, subject to the provisions of Section 2.1.A of these rules.
- B. In the absence of the mayor, upon the inability to act, or upon the request of the mayor, the Mayor Pro Tem shall preside and shall have all the powers and authority of the mayor.

1.4 Councilors' Responsibilities

- A. Initiation of Proposals for Action
 - 1. Requests for initiation of legislation shall be directed to the Village Administrator. As sponsor of legislation, it is the responsibility of the Councilor to present the proposal to the Governing Body. Village staff are available to assist in the preparation of necessary documents.
 - 2. Substitute legislation. A proposal for a substitute ordinance or resolution in accordance with section 2.4.D shall be submitted through the Village Administrator and made available to the members of the Governing Body at least seventy-two (72) hours prior to the meeting at which the matter is to be discussed.
- B. In addition to other duties, responsibilities, and rights, the Governing Body shall:
 - 1. In all public statements, make clear that they speak only for themselves unless authorized by the mayor or a majority of the of the council to speak for the Governing Body as a whole.
 - 2. Ensure that the mayor is informed, as soon as practicable, of significant communications with outside entities, be they either directed to, or initiated by the Councilor.
 - 3. Refrain from negotiating contracts on behalf of the Village, without authority from the Village Administrator. Only the Village Administrator or their designee can negotiate a contract on behalf of the Village.

1.5 Adopted Rules

- A. Any matter not covered by these rules shall be governed by decision of the mayor, applying Robert's Rules of Order (current edition).
- B. These rules or any part thereof may be amended, repealed, altered, or rescinded by a vote of a majority of the Governing Body, after notice of intended proposal. Such notice shall be presented by resolution at a regular meeting of the Governing Body.
- C. Violation of these rules does not invalidate an action of the Governing Body.

1.6 Supplemental Legal Opinions

- A. The Mayor or any Councilor may request a supplemental legal opinion by making a written request to the mayor or administrator and having the request placed on the agenda of the Governing Body.
- B. The request for supplemental legal opinion shall identify the opinion from which the supplemental opinion is sought and the basis for disagreement with the opinion.

- C. The Governing Body may, in its discretion, approve or reject the request for a supplemental legal opinion by a majority vote of its members.
- D. If the Governing Body approves the request for supplemental legal opinion, the lawyer or law firm contracted by the Village will create the requested document.
- E. The Governing Body will approve no more than one supplemental legal opinion on any given subject. This provision does not prevent the Mayor or any Village Councilor from retaining an attorney using their own private funds to render additional opinions on any matter whatsoever.
- F. Any request for supplemental legal opinion which fails to obtain a majority vote in the affirmative shall not be reintroduced to the Governing Body for a period of six months, or the decision of a simple majority of the Governing Body.

Article II Procedures

2.1 Preparation and Distribution of Agendas

- A. The Village Clerk, with the approval of the Mayor and the Village Administrator, shall prepare the agenda for all Governing Body meetings.
 - 1. Councilors may request an item be added to an agenda during the future agenda item at a regular council meeting, or by submitting a request in writing to the Village Clerk via email. If an item requested by a Councilor is not placed on an agenda for a specific future meeting, the Councilor may request a vote of the Governing Body on the question of whether to add such item to a specific future agenda. Such item shall be added to the agenda for the chosen meeting if a majority of Councilors present vote in favor of doing so.
 - 2. The Village Clerk shall ensure that scheduled public meetings and hearings have been duly advertised.
- B. All material to be presented to the Governing Body shall be submitted to the Village Clerk not later than 5:00 p.m. the day before an agenda is due to be posted.
- C. An ordinance, resolution, or communication is deemed introduced to the Governing Body when it has been filed with the Village Clerk and issued a number.
- D. The agenda, along with introductions and related materials, shall be available to each member of the Governing Body and on the Village website at least 72 hours prior to any meeting.

E. Agendas will be posted following the guidelines set forth in Article 1.1 B of these Rules of Procedure.

2.2 Minutes

- A. Minutes shall include at a minimum the date, time, and place of the meeting; the names of members in attendance and those absent; the substance of the proposals considered; and a record of any decisions and votes taken that show how each member voted.
- B. Approval of the minutes shall be placed on the consent agenda. If members of the Governing Body believe that the minutes need to be amended, they may request the item be removed from the consent agenda and may make a motion to amend the minutes.

2.3 Order of Business

- A. The order of business of the Governing Body shall be conducted in the following order, to the extent that there are items relevant to each section for that meeting:
 - 1. Call to order/Pledge of Allegiance
 - 2. Roll call of Governing Body
 - 3. Approval of Agenda
 - 4. Presentations by Visitors, Staff, or Committees
 - 5. Confirmation of New appointments (reappointments will be included in the consent agenda)
 - 6. Reports by Officers
 - 7. Corraleños' forum
 - 8. Councilors' forum
 - 9. Consent Agenda
 - 10. Items Removed from the Consent Agenda
 - 11 Public Hearings on Appeals
 - 12. Old Business
 - 13. New Business
 - 14. Announcements and Future Agenda Items
 - 15. Adjournment
- B. The Mayor may, during a meeting, rearrange items on the agenda to conduct business before the Governing Body more efficiently or to accommodate persons required for one or more particular items.
- C. The order of business for special and emergency meetings shall follow the same format as for a regular meeting but will include only those items of business necessary to conduct the meeting.

2.4 Ordinances and Resolutions

- A. An ordinance ranks highest in authority of all actions of the Governing Body. If duly enacted, an ordinance has the force of law within the municipality and may be enforced in municipal court.
 - 1. Ordinances shall be adopted in accordance with section 2-61 of the Village Code.
 - 2. An ordinance is open to amendment on first reading or upon second reading, provided the amendment does not constitute substantive change.
 - 3. Substantive amendments offered at a second reading shall require adoption of the ordinance be postponed to a subsequent meeting.
- B. A resolution is an internal legislative act which is a formal statement of policy concerning matters of special or temporary character.
 - 1. Governing Body action shall be taken by resolution when required by law and in those instances where a formal expression of policy is desired.
 - 2. Resolutions shall be adopted in accordance with Section 2-62 of the Village Code.
 - 3. Resolutions are open to amendment provided such amendment does not constitute substantive change.
 - 4. Substantive amendments offered to resolutions may require adoption of the resolution to be postponed to a subsequent meeting.
- C. An ordinance or resolution which has been introduced is in the possession of the Governing Body and may be withdrawn only with the consent of the Governing Body.
- D. Substitutes for Ordinances and Resolutions.
 - 1. A Councilor may recommend that every clause in an ordinance or resolution be changed and that entirely new matter be substituted, so long as the new matter is relevant to the title and subject of the original measure. The introduction of substitute ordinances or resolutions shall follow section 1.4.A.2.

2.5 Approvals

- A. Approvals are the class of action in which the Governing Body shall make the final determination upon the recommendation of the Mayor or Village Administrator. Those items requiring approval by the Governing Body shall include, but are not limited to, the following:
 - 1. Mayor's appointments to boards and commissions
 - 2. Joint Powers Agreements, or other administrative requests involving expenditures of Village funds
 - 3. Contracts as directed by the Village Procurement Policy

2.6 Motions

A. Presentation of Motions

- 1. Main Motion: a main motion presents an ordinance, resolution, or other proposition for passage, adoption, approval, or rejection. The question is usually stated in the positive form i.e., "to pass," "to adopt", "to approve", "to confirm", etc. To make a proper motion, a Councilor must obtain the floor by stating "Madame/Mister Chair [or Mayor], I move that ..." and then state the motion.
- 2. A main motion must be seconded before debate can take place and only one main motion may be on the floor at a time. A Councilor may give brief explanatory comments prior to stating the motion but must refrain from debate until the motion has been seconded. In the absence of a second, the motion fails. Main motions are debatable, amendable, and can be reconsidered after adoption.
- 3. Motions become the official recorded statement of an action taken by the Governing Body. A motion should therefore be worded in a concise, unambiguous, and complete form appropriate to such a purpose.
- 4. A motion should not be offered if its only effect is to propose that the body refrain from doing something since the same result can be accomplished by no motion at all.
- B. Withdrawal and modification of motions.
 - 1. Until a motion is seconded and stated, the mover may withdraw or modify the motion without consent. When a motion is seconded and stated, it is then in the possession of the Governing Body and can, therefore, be withdrawn or modified only by consent of the body.

2.7 Postponement of Action

- A. Postponement (to a definite time): the motion to postpone defers action on a pending question to some definite day or meeting. When a question has been postponed to a certain time, it becomes an order of the day for that time. When the time to which a question has been postponed arrives and the question is taken up, it can be postponed again if the additional delay will not interfere with the proper handling of the postponed question. The motion to postpone is debatable, amendable, and may be reconsidered.
- B. To Table (postpone temporarily): any measure before the Governing Body may be tabled temporarily to be heard later **at the same meeting**. Items must be removed from the table and acted upon prior to the adjournment. The motion to table is not debatable, not amendable, and cannot be reconsidered.
- C. To Remove From the Table (resume consideration): the purpose is to bring before the Governing Body for action a question that has previously been laid on the table. The motion to remove from the table is not debatable, not amendable, and cannot be reconsidered.

- D. Reconsideration of Action
 - 1. The purpose is to permit the Governing Body to reconsider a vote on previous action. The reconsideration of a negative vote on final action is as proper as reconsideration of a favorable vote.
 - 2. The motion to reconsider may be made at the same meeting or a subsequent meeting. However, certain rules apply as appropriate under the circumstances.
 - 3. The motion must be made by a member who voted on the prevailing side.
 - 4. The motion to reconsider is inappropriate after the action taken has gone into effect or after it is too late, for any reason, to reverse the action taken.
 - 5. The determination of reconsideration is dependent on the passage or failure of the motion for reconsideration.
 - 6. Should the motion for reconsideration pass, the item is immediately before the Governing Body to be acted upon or scheduled for hearing at a subsequent meeting.
 - 7. Should the motion for reconsideration fail the item remains as adopted.
 - 8. Either the motion to reconsider or the notice of intent to reconsider must be made not later than the next regular meeting. A member of the Governing Body may indicate notice of intent to propose reconsideration either orally or in writing to the Village Clerk.
- E. The effect of making the motion to reconsider, or of giving notice of the motion, is to suspend all action on the subject of the motion until the reconsideration is acted upon.
- F. Reconsideration at a subsequent meeting
 - 1. When notice is required for a question, the Governing Body shall comply with all rules requiring public notice.
 - 2. If reconsideration will be taken up at a subsequent meeting, notice of intent will be placed on the agenda. The determination of reconsideration is dependent on the passage or failure of the motion for reconsideration.
- G. Debate on the motion to reconsider will be limited to the merits of the reconsideration and not the merits of the question to be reconsidered.
- H. The passage of the motion to reconsider requires a majority vote, even if the measure to be reconsidered requires a two-thirds vote.

2.8 Appeal a decision of the Mayor

A. An appeal must be made promptly before any debate or other business has Intervened. When an appeal is taken, the Mayor should clearly state the decision being appealed and may state his reasons for his decision. If there is no debate, or when debate has concluded, the Mayor may put the question to the Governing Body. A majority vote of those present sustains a decision of the Mayor.

2.9 Amendments

- A. Every amendment proposed must be relevant to the subject of the proposition.
- B. A proposed amendment takes precedence over the original motion out of which it arises and must be voted upon before the original motion.
- C. After an amendment is adopted, the question as amended must be put to a vote.
- D. Rejection of an amendment leaves the pending question worded as it was before the amendment was offered.
- E. Form of amendments:
 - 1. Amendments should be offered in a concise, unambiguous, and complete form of a motion.
 - 2. In form, amendments may be divided into the following types:
 - a. To add (that is to place at the end)
 - b. To insert
 - c. To strike out
 - d. To strike out and insert
- F. Decision on amendments
 - 1. An amendment, once adopted, may not thereafter at the same meeting be changed or modified, except upon reconsideration of the vote by which it was adopted.
 - 2. When a proposed amendment has been defeated, the same amendment may not be proposed again without first reconsidering the vote by which the amendment lost.
- G. The Mayor may require amendments to be submitted in writing.
- H. Withdrawing Amendments and Accepting Modification
 - 1. Amendments may be withdrawn before being seconded and stated by the Mayor. After it is seconded and stated, it is in the possession of the Governing Body and may be withdrawn only with the consent of the Governing Body.
 - 2. A member may modify an amendment before it is seconded and stated by the Mayor. After it is seconded and stated, it is in the possession of the Governing Body and can be modified only with the consent of the Governing Body. The Mayor may put the question of modification without waiting for a motion, if there is no objection.

ARTICLE III RULES OF ORDER

3.1 Rules of Debate.

Debate is the essential feature of a legislative body. It is the means by which the opinions of members are exchanged, questions deliberated, and conclusions reached on the business before the body.

- A. To permit debate:
 - 1. There must be a debatable question before the body, and one member must have been recognized as entitled to speak.
 - 2. All debate must be addressed to the Mayor, and not to the members.
 - 3. Debate must be confined to the question before the body.
- B. Time limits: The Mayor may set time limits in debate.
- C. Call the Question (Previous Question): Debate may be closed immediately by calling the question. The motion for the call for the question may motivate unanimous consent to end debate. Before such a motion has been seconded, the chair may ask if there is any objection to closing debate. If there is no objection, the Mayor shall immediately call the question. If any Councilor objects, the Mayor shall ask if there is a second to the motion. If there is a second to the call, he must immediately take a vote on whether to order the call for the question. The call for the question requires a majority vote before the vote on the question to which it is applied. The call for the question is neither amendable nor debatable and cannot be reconsidered.

3.2 Rules of Voting

- A. Each Councilor in attendance must vote for or against all measures before the Governing Body, unless there is a conflict of interest, for which abstention is recognized. Such conflict-of-interest disclosure shall be recorded in the minutes.
- B. A member shall not explain his vote during voting, which would be the same as debate at such a time.
- C. Except for procedural matters, voting shall be by roll call and each Councilor's vote shall be recorded in the minutes. Roll call votes shall be at random, but a failure to call for votes at random shall not affect the validity of any vote. Actions declared as procedural by the Mayor may be decided by a show of hands or voice vote.
- D. No member of the Governing Body shall participate in the discussion, debate, deliberation, or vote, or otherwise take part in the decision-making process on any agenda item before the Governing Body in which the member has a conflict of interest. Further, to avoid the appearance of impropriety, any member determined

to have a conflict of interest on any agenda item before the Governing Body shall leave the meeting room, except that if the matter is being considered at a public meeting, the Governing Body member may remain in the area of the room occupied by the general public.

E. The Mayor shall vote only in case of a tie vote among the Councilors present.

3.3 Decorum

- A. The Mayor shall preserve the order and decorum, decide all questions of order, and conduct the proceedings of the meeting in accordance with these procedures. Any questions on a matter of order and decorum shall be resolved by referring to the current edition of Roberts Rules of Order.
- B. Members must address all remarks though the Mayor.
- C. Members of the Governing Body shall confine their remarks to the question under discussion or debate, avoiding personal references or attacks on fellow members, staff members, or members of the public. No member of the Governing Body shall engage in private discourse or commit any other act tending to distract the attention of the Governing Body from the business before it.
- D. A member who resorts to persistent irrelevance or persistent repetition may be directed to discontinue their speech by the Mayor.
- E. Point of Order. A Councilor may call attention to the violation of the rules or a mistake in procedure by rising to a point of order. The Mayor may permit a full explanation before ruling on the claim and may submit the question to the Governing Body for decision by a majority vote. The Mayor is not required to decide any point of order not directly presented in the proceedings of the body. Such an assertion does not require a second, is not debatable or amendable and cannot be reconsidered.
- F. Question of Privilege. Questions of privilege do not relate to pending business but have to do with special matters of immediate and overriding importance which, without debate, should be allowed to interrupt the consideration of anything else. The Mayor makes a ruling as to whether it is admitted as a question of privilege and whether it requires consideration before the pending business is resumed.
- G. Members of the public who wish to address the council shall sign in on the sheet posted by the front door of the Council Chambers before the meeting begins, or if they wish to participate by Zoom, they must email or call the Village Clerk before 12:00 pm the day of the meeting to have their name added to the sign-in sheet.
- H. While the Governing Body is in session, no person, either of the public attending the meeting nor members of the Governing Body, shall act in a disorderly manner

while speaking during a meeting. People shall also refrain from making any personal, impertinent, or slanderous remarks during a meeting. The Mayor may bar anyone acting improperly from continuing to address the Governing Body.

I. The Chief of Police or such police officer as is designated the chief's alternate shall be the sergeant-at-arms of the Governing Body and shall carry out all orders of the Mayor for the purpose of maintaining the order and decorum of the session. Upon order of the Mayor, it shall be the duty of the sergeant-at-arms to place any person who violates these provisions under arrest and cause such person to be prosecuted upon the complaint of the Mayor.

3.4 Appeal Hearing Procedures

- A. All appeals properly taken to the Governing Body from a decision of an official or subordinate board or commission shall be conducted in accordance with the rules of this section.
- B. Reasonable efforts shall be made to give notice of public hearings to all interested people. Notice of public hearings shall state the subject, the time and place of the public hearing, the manner in which interested people may express their views, and where interested people may obtain copies of the material that is the subject of the hearing. Notices of hearing shall be posted following section 1.1.B. Certified letters will be sent to parties affected if such notice was required at the hearing in which the matter being appealed was originally heard.
- C. At the beginning of the appeal hearing, the Mayor shall identify the parties to the public hearing. Parties are those people who have an immediate, pecuniary, or direct interest that will be substantially and specifically affected by the proceeding. The Mayor shall also identify witnesses sponsored by such parties, and any other interested person wishing to address the Governing Body. Any person wishing to give testimony or address the Governing Body must register with the Village Clerk, giving their name and address, and whether they wish to speak as a proponent, opponent, or otherwise. Any person, other than witnesses who have been designated by a party, who fails to register to speak with the Village Clerk in the manner prescribed by Section 3.3.G shall not be permitted to speak until all those who signed in have spoken.
- D. Any person offering testimony in the proceeding will be sworn by the Village Clerk and are subject to cross-examination by the parties and the Governing Body. Objections to the proffered testimony of any person must be made at the time the testimony is offered. If the Governing Body allows new testimony on an appeal, an interested person does not have to have appeared before the subordinate official or body from which the appeal is taken (*e.g.*, before the Planning and Zoning Board in a land use proceeding).

- E. Appeals of final decisions of the Planning and Zoning Commission can only be brought by an "aggrieved person". An aggrieved person is a person who has a direct personal or pecuniary interest, or a property right, which is directly affected by the decision being appealed. The aggrieved party's interest must be an immediate and substantial consequence of the decision, and not merely nominal or remote.
- F. The Mayor may change the order of speakers so that testimony is heard in the most logical groupings, e.g., proponents, opponents, adjacent owners, vested interested, etc.
- G. The Mayor will introduce the item, open the public hearing, and call upon the staff to submit its report into evidence and request the proponent ("appellant") to describe the matter under consideration.
- H. Under Village Ordinances some Appeals are on the record appeals and some are de novo. The Mayor and staff will clearly identify for the parties and Council whether the hearing is on the record or if new evidence is allowed (de novo).
- I. If allowed by Ordinance, interested persons shall have the opportunity to submit data, views, or arguments orally or in writing. All written material must be marked as exhibits, submitted to the Clerk, and placed into evidence as part of the administrative record. Cross examination by a party of a witness or interested person expressing their views, although expressly permitted, may be limited at the discretion of the Mayor.
- J. The Mayor may establish reasonable speaker time limits and otherwise control presentations to avoid repetition or the introduction of irrelevant matters. Additional time may be granted if appropriate and necessary, in the Mayor's discretion, to secure a full and fair presentation of testimony or legal argument.
- J. After the proponents and opponents have had an opportunity to be heard, the Mayor will call for rebuttal. A proponent or opponent speaking in rebuttal shall not introduce new materials.
- K. After the Governing Body has heard all the evidence, the Mayor closes the public hearing. Nothing further shall be admitted into the record. The Governing Body may discuss and debate ("deliberate") the evidence presented. Deliberation may be conducted in either an open or closed session of the Governing Body. After concluding its deliberations, a motion concerning the subject of the matter of the appeal is in order. Following the motion and its second, additional discussion may occur among the body. The purpose of this discussion is to formulate the agreed upon relief and the factual and legal basis for such relief.
- L. The Governing Body shall promptly prepare a written statement that includes an order granting or denying relief and a statement of the factual and legal basis for the order; shall file the order with the Village Clerk, and shall serve a copy of the

written decision and the requirements for filing an appeal to all persons who appeared as parties in the proceeding and every person who has filed a written request for notice of the final decision in that particular proceeding.

Revised: January 29, 2024

Capital Appropriations

Appropriation ID: F2877

Home Back

Appropriation Year	2021
Appropriation Title	CORRALES FIRE FCLTY CONSTRUCT
und Code	SEVERANCE TAX BONDS
EO 2013-006 Eligibility	COMPLIANT
Sond Sale Date	6/22/2021
Bond Series Number	STB21A
Amount of Bond Sale	\$0
Category	Local
Subcategory	LAW ENFORCEMENT & PUBLIC SAFETY
County	Sandoval
State Amount	\$200,000
Chapter/Section/Paragraph	138 / 29/318
Reversion Date	6/30/2025
SHARE/BOF Data	
Expended Amount (SHARE)	\$0
Appropriation Balance (SHARE)	\$198,000
Expended Amount (BOF)	\$0
AIPP Amount (BOF)	\$2,000
Reversion Amount (BOF)	\$0
Appropriation Balance (BOF)	\$198,000
Last Update (SHARE/BOF)	***
State Agency Data	
CIP Project #	
CIP Priority #	
Local Fiscal Agent Code	29002 - Corrales
Reauth from Prior Project Amount	\$0
Amount Obligated	\$0
Project End Date	6/30/2025
Expended Amount	\$0
AIPP Amount	\$2,000
Reauth of Balance to New Project	\$0
Reauth to Project #	
Reversion Amount	\$0
Project Status	Purchase in process. Grant Agreement fully executed. 0100 - Appropriated
	Submit NOO
Goal/Milestone achieved last quarter	
Goal/Milestone for next quarter	Submit PR
Project Phase	0200 - Purchase in Process - Ad/Bid
Calculated Balance	\$198,000
Last Agency Update	
Last Submission Date	3/20/2023 12:00:00 AM
Local Data	
Expended Amount (Local Entity)	\$0
Current Balance (Local Entity)	\$200,000
Project Status (Local Entity)	5/25/23 Corrales Fire Facility 198,000 will be working on NOO at beginning of FY 24. 2/20/2023 Fire facility 198,000 reviewing quotes of purchases for this project, then will issue a NOO, 12/14/2022 Getting quotes to start moving forward on notice of obligation. 11/15/22 Fire Facility getting quotes to start moving forward on Notice of Obligation reversion date of 6/30/2025 9/22/22 Getting quotes to start moving forward on Notice of Obligation reversion date 6/30/2025 7/28/2022 getting quotes to move forward for FY 23 5/16/22 2000 taken out for AIPP STB working on quotes for facility. reversion 6/30/25. 2/24/2022 Received contract. Created budget. Looking at design options. 12/1/21 Waiting on State to send the contract to the Village of 200,000 7/26/21 waiting for contract 6/27/2014 willing for sense for sense for a sense of the sense of
The first the second the second state is	6/17/2021 waiting for new fiscal year to proceed.
Project Phase (Local Entity)	0100 - Appropriated
Goal/Milestone achieved last quarter (Local Entity)	
Goal/Milestone for next quarter (Local Entity)	
Valid Contracts in Place (True/False)	False
No activity for month being reported (True/False)	False
Last Submission Date (Local)	5/25/2023 12:00:00 AM

PROJECT TIMELINE

	Date Completed,						
	Expected,						
	Completion Date	Amount Funded	Future Funding				
	or N/A	to Date	Amounts	Funding Sources	Contractor Name	Contract Amount	Comments
Grant Agreement Executed		\$0	\$0			\$0	
Water Rights		\$0	\$0			\$0	
Easement & Right-of-Way		\$0	\$0			\$0	
Acquisition		\$0	\$0			\$0	
Archaeological Studies		\$0	\$0			\$0	
Environmental Studies		\$0	\$0			\$0	
Planning		\$0	\$0			\$0	
Design		\$0	\$0			\$0	
Construction		\$0	\$0			\$0	
Furnish/Equipment		\$0	\$0			\$0	
Total	- 1	\$0	\$0			\$0	


Corrales/ICIP 29002Project ID:37880

Friday, February 9, 2024

	Project Budget	TO						GOB	OTHER	CAP	Source(s)	Funding	Please complete (Authority Loans	State Grant Fund	Secured and Potential Funding Budget:			Scope of Work:	Legislative Language:	Project Location: 4324 Corrales Road Corrales NM 87048	Total project cost:	Contact Name:	Project Title:	Year/Rank 2025
	- Complete the	TOTALS											table below with	(NMFA), Tribal	ding should only	ential Funding B		GS	Th	to	: 4324 Corrales Ro	t: 1,300,000	Melanie Romero	Fire Substation #3	5 003
Completed	Budget below. O	1,300,000	0	0	0	0	0	1,000,000	200,000	100,000	Amount	Funding	all secured and p	Infrastructure F	be requested wh	udget:		et this increased nec A price agreements.	e Village has a high	in, design, construct	pad Corrales NM 8	000	го	1#3	Pri
I Funded to Date	nly include unfunded		No	No	No	No	No	Yes	No	No	Yes or No	Applied For?	Please complete table below with all secured and potential funding sources.	Fund (TIF), Water Tr	en all other funding s			d. The scope of work will The Village will comply	demand for both fire and	and equip a fire substation	37048				Priority: High
2025	or unsecured funds under	1,200,000	0	0	0	0	0	1,000,000	200,000	0	Secured	Amount	ces.	Authority Loans (NMFA), Tribal Infrastructure Fund (TIF), Water Trust Board (WTB), Public School Facility Authority (PSFA), Colonia's Infrastructure Board (CIB), etc.	State Grant Funding should only be requested when all other funding sources have been exhausted if entity is providing matching funds, i.e. Federal, Local Taxes, Fees, NM Finance			meet this increased need. The scope of work will include planning, designing, constructing and equipping a life subsi GSA price agreements. The Village will comply with all policies and regulations within the State Procurement Code.	medical services due to 1/3 of t	to plan, design, construct and equip a fire substation for Corrales, Sandoval County	Latitude:	Proposed p	Contact Phone:	Class:	
2026	each project year. Note: Estimated Co	0	0	0	0	0	0	0	0	0	to Date	Amt Expended		School Facility Authority	d if entity is providing m		-	s within the State Procurement	he population being over age (y	35.222515	Proposed project start date: 01/2023	one: 505-897-0502	New	
2027	ct year. Note: Funded to Date col Estimated Costs Not Yet Funded										Received	Date(s)		(PSFA), Coloni	atching funds, i			re substation, stratt t Code.	55, and an increase		Longitude	13	Contact E-mail:	Type/Sub	
2028	e column must equal the nded							approved 11/2023			Comment			ia's Infrastructure Board	.e. Federal, Local Taxes			Spically incaled to ocst serve	in population overall. The d		Longitude: 106.615746		-mail: mromero@corrales-nm.org	Type/Subtype: Facilities - Fire Facilities	
2029 Total Project Cost	Project Budget - Complete the Budget below. Only include unfunded or unsecured funds under each project year. Note: Funded to Date column must equal the amounts listed above here. Estimated Costs Not Yet Funded							3						d (CIB), etc.	, Fees, NM Finance			meet this increased need. The scope of work will include planning, designing, constructing and equipping a fire substation, substation, substation to easi so to the provide model of the scope of work with all policies and regulations within the State Procurement Code.	The Village has a high demand for both fire and medical services due to 1/3 of the population being over age 65, and an increase in population overall. The department needs to be expanded to				ales-nm.org	lities	ID:37880

Infrastructure Capital Improvement Plan FY2025-2029

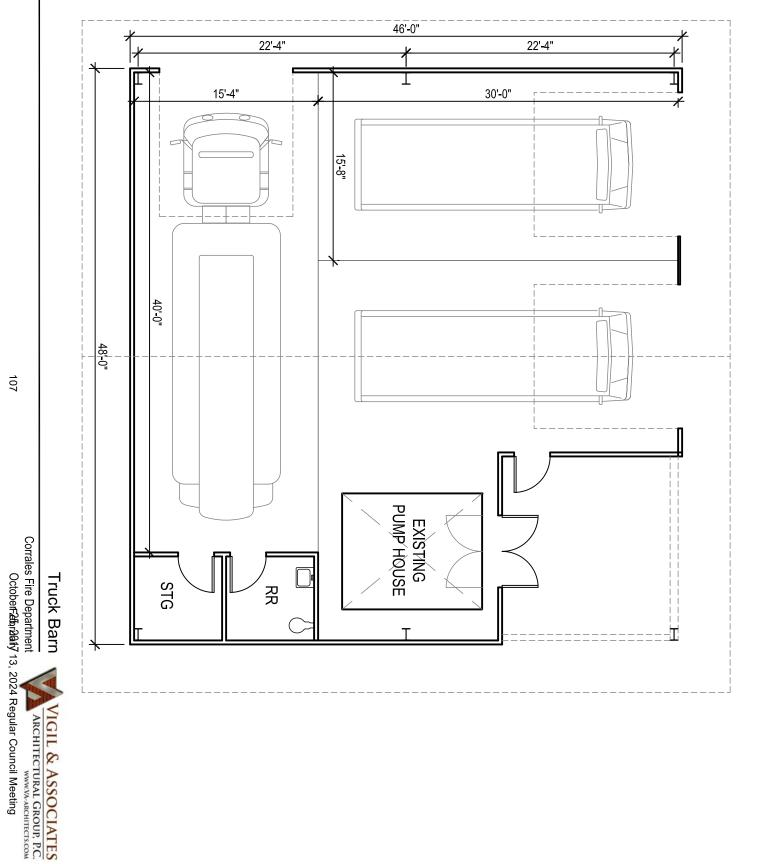
ICIP Capital Project Description



February 13, 2024 Regular Council Meeting



February 13, 2024 Regular Council Meeting



PUBLIC WORKS EXPENDITURES Bonds Village of Corrales Roac

Obligation Bonds Series 2021 Village of Corrales, New Mexico General

Bond Total Public Works Parks & Recreation

\$2,065,000.00 \$1,500,000.00 \$500,000.00

Public Works Expenditures Equipment

General Obligation Bond Water Truck Tractor Mower

Motor Grader Engine Replacement

\$1,500,000.00 - **\$189,504.05**

- \$171,568.99
- \$38,212.50
- \$1,100,714.46

Public Works Expenditures Design

- General Obligation Bond Balance
- Sereno Drainage Design
- Reclining Acres Design

Balance

\$1,100,714.96 -\$68,250.00 -\$73,760.00 \$958,704.46

Public Works Spending Grants Match

- General Obligation Bond Balance
- LGRF L300263 (\$206,668.00) Camio De Lucia, Manzano, Sagebrush
- MAP L300282 (\$520,000.00) Loma Larga Mill & Fill
- LGRF L300291 (\$106,667.00) Coronado Design, Cadillo Repave
- MAP L300308 (\$526,972.99) Cabezon Design Build
- COOP L300313 (\$105,861.00) Cadillo Repave/La Entrada Repave
- MAP L300352 (\$422,889.00) Sealcoat Loma Largo
- TPF LP30042 (\$998,397.00) Design Build Sagebrush Repave
- Project Oversite (Engineers Stamp Required)


Balance

* Purple Denotes complete

\$958,704.46 -\$51,667.00 -\$130,000.00 -\$26,667.00 -\$131,743.00 -\$105,722.00 -\$51,667.00 <u>-\$26,193.80</u> \$436,521.46

Public Works Drainage Sereno Drainage (From Loma Larga)









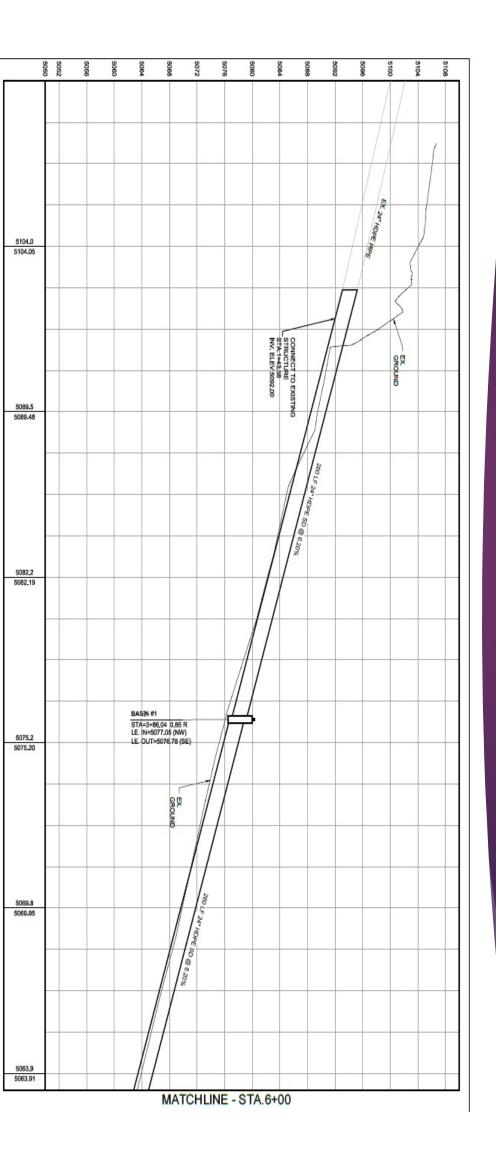
Sereno Drainage Looking West along Judith Doughty's property



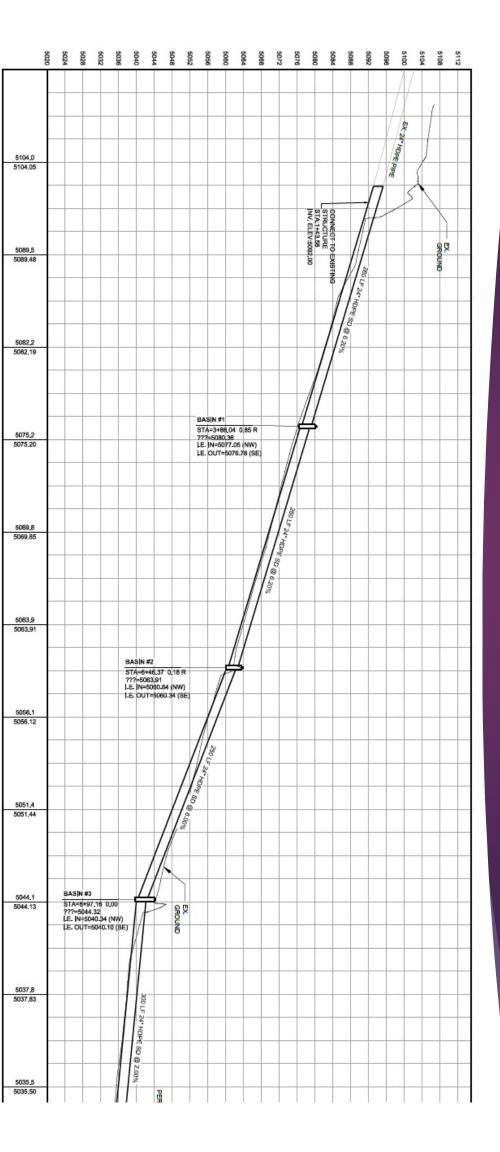


Sereno Drainage Looking East from Sereno Road

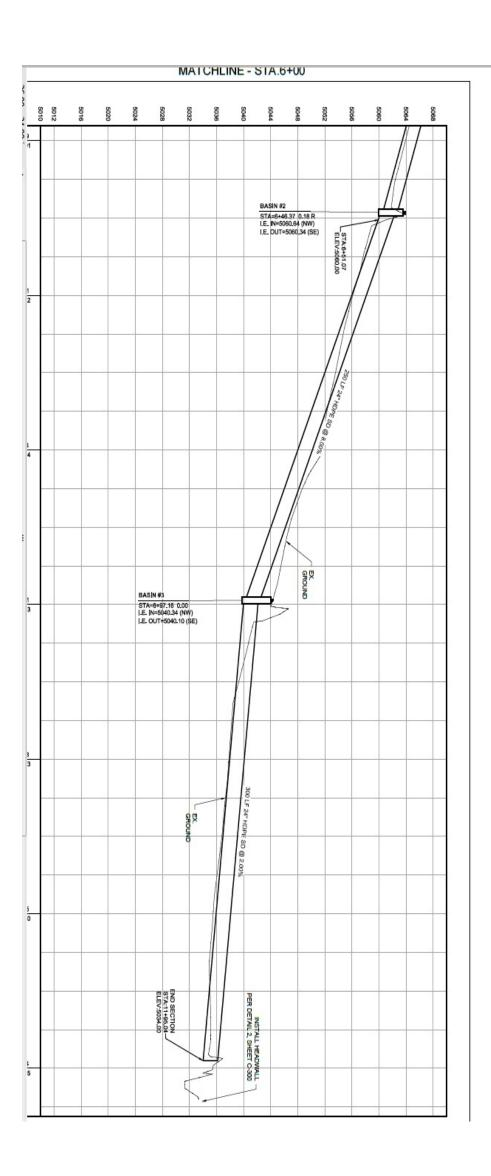
February 13, 2024 Regular Council Meeting



Sereno Profile



Sereno Profile



Sereno Profile (Elevation Difference of 74 Feet)

STORM DRAIN PLAN - STATION 6+00 - END

Sereno Drainage Estimate

Cost Estimate Sereno Road Drainage

Install 24" Culvert with Inlets and Diversion

_	_	_	_	_	_	_	_	_	_	_	_				_				 _		
											8	7	6	5	4	ω	2	1		Drainage	ltem
Total:	NMGRT @ 7.8125			Quality Testing	Engineering Oversite	Subtotal					Density Testing	Mobilization	Traffic Control	Construction Staking	Gravel Base	Subgrade Prep 6" @ 95% compaction	Drain Basin Installation	Install 24" ADS 12N Culvert			Description
				HR	5%						ΗR	Day	Day	HR	TΝ	YS	EA	F			Unit
				30	1						30	1	6	24	90	4,800	ω	1,200			Quantity
				\$130.00	\$20,905.60						\$130.00	\$50.00	\$940.00	\$180.00	\$29.00	\$3.00	\$11,300.00	\$195.00			Unit Cost
\$343,587.66	\$24,897.66			\$3,900.00	\$14,990.00	\$299,800.00					\$3,900.00	\$50.00	\$5,640.00	\$4,300.00	\$2,610.00	\$14,400	\$34,900.00	\$234,000.00			Cost


Sereno Drainage

- Bond Balance
- Sereno Drainage Estimate
- Series 2021 Balance

\$410,327.66 - <mark>\$343,587.66</mark> \$66,740.00

2110i Vactor Purchased With American Rescue Funds







Coronado Road (Design Complete)

Coronado Road Estimate

Cost Estimate Coronado Road Repave

Repave with inverted to alleviate flooding

ltem	Description	Unit	Quantity	Unit Cost	Cost
Roadway					
1	Pulverize existing asphalt up to 6"	ΥS	8,555.55	\$3.25	\$27,805.54
2	Soil export/import	CY	2,852	\$26.00	\$74,152.00
ω	Subgrade Prep 6" @ 95%	YS	8,555,55	\$1.75	\$14,972.21
	compaction				
4	3" B Res w/PG 70-22 NMDOT SP3	YS	8,555.55	\$20.00	\$171,111.00
5	Base Course	TN	2,243	26.90	\$60,336.70
6	Prime Coat	TN	3.6	\$800.00	\$2,800.00
7	Construction Staking	HR	80	\$180.00	\$14,400.00
	- 2	- 52		- 2.1	
80	Traffic Control	Day	28	\$940.00	\$26.320.00
9	Flagging	Day	28	\$612.54	\$17,151.12
10	Mobilization	Day	1	\$50.00	\$50.00
11	Density Testing	HR	30	\$130.00	\$3,900.00
12	4" Reflectorized Striping	LĿ	17,111.10	\$.30	\$5,113.33
	Subtotal				\$418,111.90
	Engineering Oversite	5%	1	\$20,905.60	\$20,905.60
	Quality Testing	HR	30	\$130.00	\$3,900.00
		0-0			8 8
	NMGRT @ 7.8125				\$30,397.92
	Total				CA 31C CTA 3






Reclining Acres (Design Ongoing)

February 13, 2024 Regular Council Meeting

Reclining Acres Estimate (Not Complete)

Estimate will be comparable to Coronado Road



Meadowlark Lane Repave Design

Meadowlark Lane Repave (Estimate) (Will apply for MAP Grant)

Cost Estimate West Meadowlark Repave

Corrales Road to Loma Larga with Bike/Pedestrian path

					12	11	10	ø	00	7	σ	U	4	ω	2	-	Roadway	Item
Total Cost	NMGRT @ 7,8125	Quality Testing	Engineering Oversite	Subtotal	4" Reflectorized Striping	Density Testing	Mobilization	Flagging	Traffic Control	Prime Coat	Base Course	3" B Res W/PG 70-22 NMDOT SP3	Construction Staking	Soil Export/import	subgrade Prep 6* @ 95% compaction	Pulverize existing asphalt up to 6^{π}		Description
	3	HR	596		5	ЦŊ	Day	Day	Day	TN	ΠN	YS	ŦŖ	CY	YS	SX	8	Unit
		6	Ľ		25,005.00	6	1	24	24	7.2	2,243	16,670	140	500	16,670	16,670		Quantity
	5	\$130.00	\$31,823.16	202	\$.30	\$130.00	\$50.00	\$612.54	\$940.00	\$800.00	54.90	\$20.00	\$180.00	\$26.00	\$1.75	\$3.25		Unit Cost
\$728,905.56	\$52,819.24	\$7,800.00	\$31,823.16	\$636,463.16	\$7,501.50	\$7,800.00	\$50.00	\$14,700.96	\$22,560.00	\$5,760.00	\$123,140.70	\$333,400.00	\$25,200.00	\$13,000.00	\$29,172.50	\$54,177.50		Cost

Village of Corrales Road Striping Estimate (Will apply for COOP Grant)

× \$10,165 \$1,696 \$1,988	a added added and a call and a		5,000 5,000 1,000 1,000 1,000 1,000 1,000 1,000 1,000 1,000 2,400 1,000 2,400 1,000 2,400 1,0000 1,000 1,000 1,000 1,0000 1,0000 1,0000 1,00000000		DON JULIO ROAD DON JULIO ROAD DON TORAS DONA MARTA DONA MARTA DONA MARTA DONA MARTA EAST LA CRITADA EAST LA CRITADA ELA CRIVE ELA CRIVE ELA CRIVE ELA CRIVE ELA CRIVE EL CANINO CARDO RESTRELA CRIVE EL DORADO ROAD EL DORADO ROAD EL DORADO ROAD EL CREY DRIVE EL CREY DRIVE EL REY D	A CAREY ROAD CHREY ROAD CHELO AZUL CIELO AZUL COROVAL ROAD COROVAL ROAD DANDELION ROAD DANDELION ROAD DANTELION ROAD DON JONES DON JONES
$\begin{array}{c ccccccccccccccccccccccccccccccccccc$			1,033 1,000 1,000 1,000 1,1500 1,		ROAD RICA TTA TTA TTA TTA TTA TTA TTA T	
4 4 4 51,253 53,239 4 4 4 5465 51,274 5465 5 51,465 51,594 51,594 51,594 51,594 4 4 4 51,594 51,594 51,594 51,594 4 4 4 51,596 51,596 51,596 51,596 5 5,598 51,596 51,596 51,596 51,596 51,596 5 5,598 51,596 <t< td=""><td></td><td></td><td>1,003 1,003 1,003 2,100 2,000 1,000 2,000 1,0000 1,000 1,000 1,0000 1,0000 1,0000 1,00000000</td><td></td><td>ROAD VICO TTA TTA TTA TTA TTA DE COUNT DE COUNT</td><td></td></t<>			1,003 1,003 1,003 2,100 2,000 1,000 2,000 1,0000 1,000 1,000 1,0000 1,0000 1,0000 1,00000000		ROAD VICO TTA TTA TTA TTA TTA DE COUNT DE COUNT	
4 4 51,455 53,239 4 4 5465 51,944 5465 51,944 53,944 53,944 4 4 53,944 53,944 53,944 4 4 53,944 53,944 53,944 4 4 53,944 53,944 53,944 53,944 53,944 53,944 53,944 53,944 53,945 51,946 51,946 51,946 51,946 51,946 51,946 51,946 51,946 51,946 51,946 51,946 51,946 51,946 51,946 53,946 53,946 51,946 51,946 51,946 53,946 53,946 51,946 51,946 51,946 51,946 51,946 51,946 51,946 51,946 51,947 51,946 51,946 51,946 51,946 51,948 51,946 51,946 51,946 51,946 51,948 51,946 51,946			1,035 1,035 1,000 1,000 1,100 1,110 1,110 1,110 1,110 1,110 1,110 1,110 1,110 1,100 1,000 1,		ROAD ROAD	A CARTY ROA CHRISTRAILO AZU CIELO AZU CIELO AZU CIELO AZU CIELO AZU CIELO AZU CIELO AZU DONUTOL DONUTION DONUTOL DONUTOL DONUTOL DONUTOL DONUTOL DONUTOL DONUTOL DONUT
4 4 4 51,253 53,239 4 4 5465 51,574 53,594 4 4 53,665 51,594 51,574 4 4 51,465 51,594 51,594 4 4 51,465 51,594 51,594 5 5,1465 51,594 51,596 51,596 5 5,1465 51,596 51,596 51,596 5 5,1465 51,596 51,596 51,596 5 5,1465 51,596 51,596 51,596 5 5,1465 51,596 51,596 51,596 5 5,1465 51,596 51,596 51,596 5 5,1465 51,596 51,596 51,596 5 5,1465 51,596 51,596 51,596 5 5,1465 51,596 51,596 51,596 5 5,1475 51,596 51,596 51,596 5 5,1475 51			1,003 1,003 1,000 2,100 2,100 2,000 1,000 1,000 1,000 2,0000		ROAD VICO TTA TTA TTA TTA TTA TTA TTA TTA TTA DENO TAACO IRIS TAACO IRIS TAACO IRIS TAACO IRIS TAACO IRIS TAACO IRIS TAACO IRIS TAAC	
$\begin{array}{c ccccccccccccccccccccccccccccccccccc$			5,635 5,601 1,601 1,601 1,100 3,640 3,640 3,640 3,640 3,906 4,702 2,264 2,264 3,906 3,906 3,906 3,906 3,906 3,907		ROAD REAL TRA ROAD DRIVE TRADA ROAD DRIVE JARCO IRIS JARCO IRIS JA	A CARTY ROA CARTY ROA CIELCO ASU CIELCO ASU CIELCO ASU CIELCO ASU CIELCO ASU CIELCORONALA COROVALA COR
Q Q S1,255 S3,239 Q Q S1,257 S1,510 Q Q S1,540 S10,165 Q Q S1,540 S10,165 Q Q S2,518 S17,358 Q Q S2,518 S1,520 S2,518 S1,520 S1,520 Q S2,518 S1,520 S2,518 S1,520 S1,520 Q S3,586 S1,520 S3,519 S1,510 S1,520 Q S3,518 S1,520 S3,518		22 22 27 m	1,035 1,000 1,000 1,000 1,100 1,100 1,100 1,100 1,100 1,000 1,		REOAD TA TA TA TA TA TA TA DENO TA TENDA T	
V V S1,259 V V S1,254 V S1,254 S10,165 V V S1,354 V V S1,355 V V S1,355 V V S1,355 V V S1,355 V V S2,518 V V S2,518 V V S2,518 S1,195 S1,195 S1,195 S1,195 S1,195 S1,195 S1,195 S1,1520 S1,195 S1,1520 <td></td> <td>20.112 21</td> <td>1,035 1,035 1,001 1,001 1,001 3,058 3,058 3,058 3,058 3,058 2,066 1,200 1,200 1,200 3,086 2,267 3,543 3,545 3,</td> <td></td> <td>ROAD VICO TRA TRA TRA TRA TRA TRA TRA TRA TRA TRA</td> <td></td>		20.112 21	1,035 1,035 1,001 1,001 1,001 3,058 3,058 3,058 3,058 3,058 2,066 1,200 1,200 1,200 3,086 2,267 3,543 3,545 3,		ROAD VICO TRA TRA TRA TRA TRA TRA TRA TRA TRA TRA	
V V S1,255 S3,239 V V S1,455 S10,165 V V S1,540 S1,540 V V S1,540 S1,540 V V S1,540 S1,540 V V S2,518 S17,356 V V S2,518 S17,356 V V S2,518 S17,356 V V S2,518 S17,356 V V S2,518 S1,520 V V S2,518 S1,520 V V S2,518 S1,520 V V S1,320 S1,520 V V S1,320 S1,520 V V S1,320 S1,520 V		22 22 21 21	1,033 1,000 1,000 1,000 1,100 1,100 2,040 3,040 3,040 2,045 2,045 3,040 3,		ROAD VIC TIS ROAD ROAD ROAD TIRADAR LANE JARCO IRIS JARCO IRIS JARCO IRIS J COMPT J COMPT J ROAD	CAREY ROA CHRISTRIAI CIELO AZU CIELO AZU CIELO AZU COROVAL F DONNELIO DONN CON DONN CON DONN TONA DONN TON
4 4 51,253 53,239 4 4 5465 51,0165 5 51,274 53,434 51,0165 4 4 51,266 53,74 4 4 51,266 53,74 4 4 51,266 53,74 4 4 51,266 53,74 5 51,661 51,266 53,74 4 4 52,518 517,558 53,766 51,426 53,434 51,526 53,766 51,426 51,526 51,526 53,766 51,526 51,526 51,526 53,558 53,558 51,526 51,526 53,558 53,558 51,526 51,526 53,558 51,526 51,526 51,526 53,558 51,526 51,526 51,526 53,558 51,526 51,526 51,526 54,527 51,526 51,526 51,526 51,526 51,526		22222222222222222222222222222222222222	1,035 1,035 1,608 1,608 1,120 1,120 3,658 3,658 1,085 1,085 3,658 1,085 3,058 3,058 1,200 1,200 1,200 1,200 3,058 3,		ROAD IVZO IVA ROAD ROAD ROAD JOWLARK LANE JOWLARK LANE JOWLARK LANE JOWLARK LANE	CHRUSTRIAI CEEUO AZU CEEUO AZU CORONALA R CORONALA R CORONALA R DANDEUR DANDEUR DANDEUR DANDEUR DONLTRE DONLTRE DONLTRE EAST ELLA EAST ELLA EAST ELLA EAST ELLA EAST ELLA EAST ELLA EAST ELLA EAST ELLA
4 4 51,255 53,239 4 4 5465 51,254 5465 51,540 51,540 51,540 4 4 53,540 510,165 51,540 51,540 51,7356 517,356 4 4 51,561 51,7356 51,766 51,766 51,661 51,661 51,766 51,7356 51,7356 51,7356 51,766 51,766 51,661 51,661 51,766 51,7356 51,7356 51,7356 51,766 51,520 53,736 51,520 53,758 53,538 51,520 51,520 53,538 51,520 51,520 51,520 53,538 51,520 51,520 51,520 51,1306 51,520 51,520 51,520 51,1305 51,325 51,520 51,520 51,1305 51,325 51,520 51,520 51,1305 51,320 51,320 51,320		F 21 21 21	1,035 1,035 1,601 1,601 2,408 3,658 3,065		NEOAD NZCO NA NA ROAD BOAD DRIVE TRADA TRADA TRADA AARCO IRIS JARCO IRIS	CHELO AZU CHELO AZU CIELO AZU CIELO AZU CIENAJA R CORONALO CORONALO CORONALO CORONALO CORONALO DANDELIOI DESERT LU DON LOREI DON LOREI DON LOREI DON LOREI DON LOREI DON LOREI DON LOREI DON LOREI CAST LA EN EAST LELA EN EAST LELA EN EAST LELA EN EAST LELA EN
H I S1.239 V V V S1.455 V V S1.455 S1.239 V V V S1.455 V V S1.455 S1.544 V V S1.544 S1.544 V V V S1.544 V V V S1.544 S1.546 S1.738 S1.738 S1.546 S1.544 S1.556 S1.546 S1.738 S1.738 S1.566 S1.576 K S1.566 S1.520 S1.596 S1.520 S1.520 S1.596 S1.520 S1.520 S1.596 S1.520 S1.520 S1.520 S1.520 S1.520 S1.520 S1.520 S1.520 S		F 22 21 21 21 21	1,035 1,605 1,601 1,500 1,1500 1,1500 2,408 3,085 3,086 2,2408 1,083 1,083 1,083 1,086 2,2408		NZO NZO TTA ROAD ROAD DRIVE DR	CHRISTRIA CHRISTRIA CHRISTRIA CHIMAJA R CHIMAJA R CHIMAJA R CHIMAJA R COROVAL D COROVAL D DONADELO DONADELO DONADELO DONALORE DON
V V S1,455 S3,239 V V S1,455 S3,239 V V S1,455 S1,590 V V S1,590 S1,590 V V S1,590 S1,515 V V S2,591 S10,165 S1,590 S1,796 S1,796 S1,796 V V S2,588 S1,796 S1,596 V S2,586 S1,596 S1,596 S1,596 V S2,588 S1,596 S1,596 S1,597 V S2,5188 S1,520 S1,520 S1,520 V S2,518 S1,520 S1,520 S1,520 V S2,518 S1,520 S1,520 S1,520 V S1,518 S1,520 S1,520 </td <td></td> <td>F 22 21 21 21</td> <td>1,035 1,603 1,601 1,1500 2,408 3,408 3,408 3,408 3,408 3,408 3,408 3,408 3,408 3,408 3,268 4,2860 2,268 4,7860 2,268 4,7860 2,268 4,7860 2,268 4,7860 2,268 4,7860 2,268 4,7860 2,268 4,7860 2,268 4,7860 2,268 4,7860 2,2680 2,26900 2,26900 2,26900 2,26900 2,26900 2,26900 2,26900 2,26900 2,26900 2,26900 2,269000 2,26900000000000000000000000000000000000</td> <td></td> <td>ROAD NZO SS RTA ROAD DRIVE DRIVE DRIVE DRIVE DRIVE DRIVE DRIVE DRIVE DRIVE</td> <td>CHRISTRIAN CHRISTRIAN CHRISTRIAN CHRISTRIAN CHIMAJA R COROVALD COROVALD COROVALD COROVALD COROVALD COROVALD DON LORE DON /td>		F 22 21 21 21	1,035 1,603 1,601 1,1500 2,408 3,408 3,408 3,408 3,408 3,408 3,408 3,408 3,408 3,408 3,268 4,2860 2,268 4,7860 2,268 4,7860 2,268 4,7860 2,268 4,7860 2,268 4,7860 2,268 4,7860 2,268 4,7860 2,268 4,7860 2,268 4,7860 2,2680 2,26900 2,26900 2,26900 2,26900 2,26900 2,26900 2,26900 2,26900 2,26900 2,26900 2,269000 2,26900000000000000000000000000000000000		ROAD NZO SS RTA ROAD DRIVE DRIVE DRIVE DRIVE DRIVE DRIVE DRIVE DRIVE DRIVE	CHRISTRIAN CHRISTRIAN CHRISTRIAN CHRISTRIAN CHIMAJA R COROVALD COROVALD COROVALD COROVALD COROVALD COROVALD DON LORE DON
4 4 4 51,253 53,239 4 4 5465 51,274 53,655 4 4 53,655 51,516 51,526 4 4 53,536 51,526 51,526 4 4 53,516 51,526 51,526 4 4 51,526 51,526 51,526 51,526 51,526 51,526 51,526 51,526 51,526 51,526 51,526 51,526 51,526 51,526 51,526 51,526 51,526 51,526 51,526 51,526 51,526 51,526 51,526 51,526 51,526 51,526 51,526 51,526 51,526 51,526 51,526 51,526 51,526 51,526 51,526 51,526 51,526 51,526 51,526 51,526 51,526 51,526 51,526 51,526 51,526 51,526 51,526		F 22 21 21 21 21	1,033 1,603 1,601 1,500 2,408 2,408 2,408 3,058 3,086 3,086	<u>, = 0 - 0 0 0 = - 0 0 0 0 0 0 0 0 0 0 0 0</u>	ROAD NZO TA ROAD DRIVE DRIVE	CHRISTRIA CHRISTRIA CHRISTRIA CHRISTRIA CORONAL CORONAL CORONAL DONICA D
$\begin{array}{c ccccccccccccccccccccccccccccccccccc$		20 21 21	1,035 1,605 1,601 1,601 1,123 2,123 3,658 1,083 1,083 1,083 1,860 1,860		ROAD VIZO VIA ROAD ROAD DRAVE	CHRISTRIAN CHRISTRIAN CHRISTRIAN CHRISTRIAN CORONADO COROVAL 6 DANDELIOI DESERT LUI DESERT LUI DESERT LUI DEN LOREI DON LORI
1 1 \$1,239 2 2 \$1,273 3 \$465 \$1,239 3 \$1,273 \$1,273 3 \$1,273 \$1,273 3 \$1,273 \$1,273 3 \$1,273 \$1,273 3 \$1,273 \$1,273 3 \$1,253 \$1,520 \$1,250 \$1,250 \$1,520 \$2,518 \$1,738 \$1,738 \$2,518 \$1,738 \$1,520 \$2,518 \$1,738 \$1,520 \$2,518 \$1,520 \$1,520 \$2,516 \$1,520 \$1,520 \$3,631 \$1,520 \$1,520 \$3,631 \$1,520 \$1,520 \$3,631 \$1,520 \$1,520 \$3,631 \$1,520 \$1,520 \$3,631 \$1,520 \$1,520 \$3,631 \$1,395 \$1,520 \$3,631 \$1,395 \$1,395 \$3,190 \$1,395 \$1,395		F 22 21 21	1,003 1,603 1,601 1,601 1,500 2,402 2,402 3,658 3,658 3,658 1,260 2,608	<u> </u>	ROAD NZO AS RTA ROAD	CHRISTRIA CHRISTRIA CHRISTRIA CHRISTRIA CORONALE CORONALE CORONALE DANDELIO DESERT LUI DESERT LUI DESERT LUI DENON LOREI DIXON DIVIO DON LOREI DON LOREI DON LOREI DON LOREI DON MARA
1 1 51,455 \$5,239 2 2 \$1,274 \$1,274 3 5465 \$1,856 \$1,856 3 \$1,516 \$1,516 \$1,526 4 1 \$1,176 \$1,566 \$1,526 51,176 \$1,566 \$1,526 \$1,526 51,176 \$1,566 \$1,526 \$1,526 51,176 \$1,566 \$1,526 \$1,526 \$1,176 \$1,566 \$1,526 \$1,526 \$1,176 \$1,566 \$1,526 \$1,526 \$1,176 \$1,526 \$1,526 \$1,526 \$1,176 \$1,526 \$1,526 \$1,526 \$1,1066 \$1,526 \$1,526 \$1,526 \$1,266 \$1,526 \$1,526 \$1,526 \$1,266 \$1,526 \$1,526 \$1,526 \$1,266 \$1,526 \$1,526 \$1,526 \$1,266 \$1,526 \$1,526 \$1,526 \$1,266 \$1,526 \$1,526 \$1,526		F 22 21 21	1,035 8,698 1,500 1,500 1,123 2,408 3,658 1,055 1,055	- <u></u>	ROAD NZO NZO RTA	CAREY ROA CHRISTRIA CHRISTRIA CHRISTRIA CHIMAJA R CORONALG COROVAL F COROVAL F COROVAL F DANDELION DESERT LUI DIXON ROA DON LOREI DON LO
1 1 \$1,273 \$3,239 2 2 \$1,273 \$3,434 3 \$465 \$1,274 3 \$465 \$1,274 3 \$1,274 \$3,434 3 \$1,590 \$1,590 3 \$1,590 \$1,590 3 \$1,661 \$1,590 3 \$1,266 \$1,590 \$1,266 \$1,266 \$1,596 \$2,518 \$17,398 \$17,398 \$2,518 \$17,398 \$17,398 \$3,764 \$1,666 \$1,696 \$2,518 \$17,398 \$17,398 \$3,795 \$3,685 \$1,520 \$3,686 \$1,520 \$3,686 \$3,686 \$1,520 \$3,686 \$3,686 \$1,520 \$3,686 \$3,686 \$1,520 \$3,686 \$3,686 \$1,520 \$3,686 \$3,686 \$1,520 \$3,686 \$3,686 \$1,520 \$3,686 \$3,686 \$1		F 22 21 20	1,035 8,698 1,601 1,123 2,408 3,658 1,083		ROAD NZO AS	CAREY ROA CHRISTRIAI CIELO AZU CIELO AZU CORONALA R COROVAL F DANDELIO DANDELIO DESERT LUI DESERT LUI DESERT LUI DIS NULIO DON LOREI DON LOREI
1 2 2 51,455 53,239 2 2 5465 51,655 5 51,556 51,556 51,556 2 2 51,561 51,556 3 51,661 51,661 51,556 2 2 52,588 51,7358 3 51,661 51,661 51,666 3 51,661 51,666 51,666 5 51,661 51,666 51,666 51,766 \$1,666 51,696 51,696 4 52,508 \$1,506 \$1,506 4 52,508 \$1,506 \$1,506 4 52,508 \$1,506 \$1,506 52,608 \$2,508 \$1,506 \$1,506 4 \$2,508 \$2,508 \$1,500 52,508 \$2,508 \$2,508 \$1,500 52,508 \$2,508 \$2,508 \$1,500 52,508 \$2,508 \$2,508 \$2,508 52,508		F 22 21 21	1,035 8,698 1,601 1,123 2,408 3,658 1,083	n = - n - n n a	ROAD	A CAREY RAA CHRISTRIAI CIELO AZU CIELO AZU CORONALA R CORONALA R COROVAL F DANDELIOI DESERT LUI DISSOR T LUI DISSOR T LUI DISSOR T LUI
1 1 S1,273 S1,239 2 2 S1,274 S1,274 3 S465 S10,165 S10,165 2 S1,266 S1,256 S1,256 4 1 S1,266 S1,256 4 S1,266 S1,256 S1,256 4 S1,266 S1,266 S1,256 5 S1,266 S1,256 S1,256 4 S1,266 S1,266 S1,256 5 S1,266 S1,256 S1,256 4 S1,266 S1,266 S1,266 5 S1,273 S1,256 S1,266 5 S1,266 S1,266 S1,266 4 S2,258 S1,266 S1,266 5 S4,349 S4,349 S3,686 5 S1,666 S1,520 S3,686 5 S3,686 S1,520 S3,686 5 S3,686 S3,686 S1,520 5 S3,686 S3,686		F 22 21 20	1,035 8,698 1,601 1,500 1,123 2,408 3,658	= - na - na na	ROAD	A CAREY RAA CHRISTRIAI CIELO AZU CHIMAJA R CORONADO CORONADO CORONAL F DANDELIO DESERT LUI DIXON ROA DIXON ROA
1 1 51,455 \$5,239 2 2 \$1,455 \$10,165 5467 \$1,536 \$10,165 \$1,536 2 \$2,538 \$10,165 \$1,536 2 \$2,538 \$17,358 \$1,556 2 \$2,538 \$1,536 \$1,526 2 \$2,538 \$1,536 \$1,526 3 \$1,646 \$1,646 \$1,646 2 \$2,538 \$1,7358 \$1,520 51,566 \$1,646 \$1,646 \$1,646 2 \$2,5766 \$1,646 \$1,696 \$2,5766 \$2,506 \$1,696 \$1,520 \$2,576 \$2,506 \$1,520 \$1,520 \$2,3260 \$2,536 \$1,520 \$1,520 \$2,3206 \$2,306 \$2,306 \$1,520 \$2,3206 \$2,306 \$2,306 \$1,520		F 22 21 21	1,035 8,698 1,601 1,500 1,123 2,408	- na - na na		A CAREY ROA CHRISTRIAT CHRISTRIAT CHRIMAJA R CORONADO CORONADO COROVAL F DANDELIOI DESERT LUI DESERT LUI
1 1 S1,273 S1,273 2 2 S1,274 S1,274 3 S465 S10,165 3 S1,286 S10,165 4 2 S1,286 4 S1,256 S1,258 5 S1,266 S1,696 5 S1,266 S1,696 5 S1,266 S1,696 5 S1,7358 S1,2996 5 S1,766 K 5 S1,696 S1,696 5		F 22 21	1,035 8,698 1,601 1,500 1,123	na na		A CAREY ROA CELEN STRIAT CELEN STRIAT CELEN STRIAT CENTRALA R CORONADA CORONAL F DANDELIOI DESERT LUI
4 4 \$1,450 \$3,239 5 \$465 \$465 \$3,530 5 \$465 \$3,534 \$1,526 4 4 \$1,526 \$3,534 4 4 \$5,518 \$17,358 5 \$2,529 \$3,536 \$17,358 5 \$1,526 \$17,358 \$5,526 5 \$1,776 K \$1,526 5,1776 \$1,526 \$1,526 \$2,538 \$2,538 \$1,526 \$1,526 \$2,538 \$3,776 \$1,526 \$2,538 \$2,538 \$3,776 \$1,520 \$3,536 \$3,520 \$3,750 \$3,536 \$1,520 \$3,536 \$3,750 \$3,536 \$1,520 \$3,536 \$3,750 \$3,536 \$3,520 \$3,536 \$3,750 \$3,536 \$3,520 \$3,536		F	1,035 8,698 1,601 1,500	na na	NA ROAD	A CAREY ROA CHRISTRIAI CIELO AZU CHIMAJA R CORONADO CORONADO CORONAL F DANDELIOT
1 2 2 31,259 2 2 31,257 35,239 2 2 5465 510,165 2 51,258 510,165 51,516 2 52,518 517,358 517,358 2 52,518 517,358 517,358 2 52,518 517,358 51,526 3 51,516 51,526 51,526 4 1 1 5546 51,526 3 51,756 51,526 51,520 3 51,756 51,520 51,520 3 54,339 54,339 51,520 3 54,339 51,520 51,520		F	1,035 8,698 1,601	na	NROAD	A CAREY ROA CHRISTRIAI CIELO AZU CHIMAJA R CORONADO CORONADO
1 2 \$1,455 \$5,239 1 2 \$1,455 \$1,556 2 2 \$1,556 \$10,165 2 \$1,556 \$10,165 \$1,526 2 \$2,538 \$17,358 \$17,358 2 \$2,538 \$17,358 \$17,358 2 \$2,516 \$1,526 \$1,526 3 \$1,666 \$1,526 \$1,526 2 \$2,518 \$17,358 \$17,358 3 \$2,516 \$1,526 \$1,526 3 \$2,506 \$1,520 \$1,520 3 \$2,506 \$1,520 \$1,520 3 \$2,508 \$1,520 \$1,520 3 \$2,508 \$1,520 \$1,520 3 \$2,508 \$1,520 \$1,520		F	1,035	na	ROAD	A CAREY ROA CHRISTRIAI CIELO AZU CHIMAJA R CORONADO
1 2 2 51.459 53.239 1 2 51.459 51.459 51.234 2 2 5465 510.165 51.234 2 51.591 51.256 51.256 51.256 2 52.518 51.256 51.256 51.256 3 51.656 51.656 51.696 51.696 4 1 1 52.568 51.596 51.596 4 1 1 52.568 51.596 51.596 4 1 1 5.258 51.596 51.596 4 5.2508 51.520 51.520 51.520		F	1,035	na	D ROAD	A CAREY ROA CHRISTRIAI CIELO AZU CHIMAJA R
1 2 \$1,455 \$5,239 1 2 \$1,455 \$1,555 2 3,454 \$10,165 3 \$1,556 \$1,586 2 \$2,548 \$17,358 3 \$1,426 \$1,426 2 \$2,518 \$17,358 5 \$1,666 \$17,358 5 \$2,564 \$1,526 2 \$2,564 \$1,696 3 \$1,626 \$1,696 2 \$2,564 \$1,696 3 \$1,626 \$1,696 3 \$2,564 \$1,696 3 \$2,576 \$1,520 3 \$1,520 \$1,520					OAD	A CAREY ROA CHRISTRIAI CIELO AZU
1 2 2 51.450 53.239 1 2 51.450 5465 510.165 2 51.531 513.543 510.165 51.526 3 4 1 51.456 51.651 51.656 4 1 1 51.456 51.656 51.696 4 1 1 51.456 51.696 51.696 51.756 51.756 51.520 51.520 51.520	,		3.344	na		A CAREY ROA CHRISTRIAI
1 1 S1,259 2 2 S1,259 3 S465 S10,165 5 S1,590 S10,165 5 S1,591 S10,165 2 2 S1,591 3 S1,561 S17,358 3 S1,561 S17,358 3 S1,661 S1,598 4 1 S2,518 5 S1,661 S1,598 5 S1,661 S1,598 5 S1,661 S1,598 5 S1,661 S1,596 4 S1,664 S1,596 5 S1,664 S1,596 5 S1,596 K		-	685	=	NSON LANE	A CAREY ROA
1 2 2 31,450 \$5,239 1 2 \$1,450 \$465 \$10,165 2 5 \$1,536 \$10,165 \$1,586 3 \$1,598 \$12,518 \$10,165 \$2,518 2 \$2,518 \$17,358 \$2,518 \$17,358 3 \$1,661 \$1,681 \$1,586 \$1,686 3 \$2,1661 \$1,686 \$1,696 \$1,696 3 \$2,664 \$1,696 \$1,696 \$1,696 3 \$2,664 \$1,696 \$1,696 \$1,696		-	3,532	-	,	Þ
1 2 S1,259 2 S1,273 S1,273 2 S465 S10,165 3 S1,590 S10,165 2 S1,590 S10,165 3 S1,591 S10,165 2 S1,590 S10,165 2 S1,591 S10,165 3 S1,661 S1,596 2 S2,518 S17,358 3 S1,661 S1,561 3 S1,661 S1,596 3 S1,661 S1,596 3 S1,664 S1,596 3 S1,664 S1,596 3 S1,664 S1,596 3 S1,664 S1,596 3 S1,696 S1,696 3 S1,696 S1					8	1
1 2 \$1,455 \$5,239 1 2 \$1,455 \$1,555 2 \$1,556 \$10,165 3 \$1,556 \$10,165 2 \$1,556 \$1,586 2 \$2,518 \$17,358 3 \$2,066 \$17,358 \$2,1661 \$1,596 \$1,596 2 \$2,596 \$17,358 \$2,596 \$2,596 \$17,358	22		2,183	na	32 CAMINO VEGA VERDE	CAMINO VI
1 1	22		764	=	CAMINO TODOS LOS SANTOS	CAMINO TO
1 2 \$1,455 \$5,239 1 2 \$1,455 \$1,254 2 \$465 \$1,274 \$1,274 2 \$1,254 \$10,165 \$1,516 3 \$1,556 \$10,165 \$1,526 3 \$1,556 \$1,556 \$1,526 3 \$1,556 \$1,556 \$1,558 3 \$2,518 \$17,358 \$17,358 \$2,1426 \$17,358 \$17,358 \$17,358	2		7,866	-	CAMINO RAYO DEL SOL	CAMINO R.
1 2 S1,259 2 S1,274 S1,274 3 S465 S10,165 3 S1,598 S10,165 2 S2,518 S17,358 3 S2,098 S17,358 5 S14,355 S17,358 5 S14,356 S17,358 5 S14,356 S17,358			6.645	-	ERMOSA	CAMINO HERMOSA
v \$1,455 \$3,299 v \$4,651 \$4,651 v \$5,463 \$10,165 v \$51,464 \$10,165 v \$51,464 \$10,165 v \$51,464 \$10,165 v \$51,930 \$11,856 v \$51,836 \$17,358 v \$5,938 \$17,358 v \$2,518 \$17,358 v \$2,518 \$17,358			5,707	-	ELUCIA	CAMINO DE LUCIA
4 \$1,455 \$3,239 5485 \$485 \$10,165 53,144 \$10,165 \$314 53,144 \$10,165 \$314 53,186 \$314 \$10,165 \$314 \$314 \$10,165 \$314 \$314 \$10,165 \$314 \$314 \$10,165 \$314 \$314 \$10,165 \$314 \$314 \$10,165 \$315 \$314 \$10,165 \$314 \$319 \$10,165 \$315 \$314 \$10,165 \$315 \$314 \$10,165 \$325 \$325 \$315 \$325 \$325 \$315			837	na	CAMINO DE LOS ARBOLES	CAMINO D
v \$1,455 \$3,299 v \$485 \$1,257 v \$485 \$10,165 v \$1,343 \$10,165 \$1,990 \$116 \$1,865 \$1,865 \$316 \$1,865 \$2,995 \$1,866 \$1,866 v \$5,918 \$17,358 v \$5,918 \$17,358			2.518	na	CAMINO DE LAS BRISAS	CAMINO D
v \$1,459 \$3,239 \$ v \$465 \$10,165 \$1 v \$1,540 \$10,165 \$1 v \$1,540 \$10,165 \$1 v \$2,156 \$1 \$1	2	2	7,890	=	CAMINO DE LA TIERRA	CAMINO D
V \$1,455 \$3,239 \$ V \$1,457 \$3,239 \$ V \$1,457 \$3,239 \$ V \$1,274 \$ \$ V \$3,445 \$10,165 \$11 V \$3,445 \$10,165 \$11 \$1,150 \$ \$ \$ \$1,165 \$11,65 \$ \$ \$1,165 \$ \$ \$ \$1,165 \$ \$ \$ \$1,165 \$ \$ \$ \$1,165 \$ \$ \$ \$1,165 \$ \$ \$ \$1,165 \$ \$ \$ \$1,165 \$ \$ \$ \$1,165 \$ \$ \$ \$1,165 \$ \$ \$ \$1,165 \$ \$ \$ \$1,165 \$ \$ \$ \$ \$ \$ \$ \$			791		CAMINO DE LA PALOMA	CAMINO D
V \$1,459 \$3,239 V \$1,590 \$3,239 V \$465 \$31,590 V \$1,590 \$31,590 V \$31,590 \$10,165 \$31,160 \$3116 \$3116			1.856		CAMINO DE CORRALES DEL NORTE	CAMINO D
V \$1,459 \$3,239 V \$1,459 \$3,239 V \$1,251 \$3,239 V \$1,254 \$10,165 V \$1,900 \$10,165 \$1 \$1,900 \$11,900 \$11,900 \$11,900	2		1.496	na	ALEGRE	CAMINITO ALEGRE
4 \$1,455 \$3,239 4 \$1,455 \$3,239 5465 \$465 \$10,165 \$15944 \$10,165 \$10,165	2.		466	na		CALLE ROJA
V \$1,459 \$3,239 V \$1,274 \$3,239 V \$1,274 \$1,274 V \$3,465 \$10165	2		6.358	na	LAS	CALLE DE BLAS
V \$1,459 \$3,239 V \$1,274 \$3,239 c465	2		4 579	= -	CALLE CONTENTA	CALLE CONTENTA
\$3,239		+ 23	1 267		VCA NOPTH	CALLE BLANCA
000 00			1,409	-	ROAD	C DE DACA RUAD
	4		202	na	1	O DE BACA DO
5914 51	. 4		412	=	2	14 BENSCICS RD
\$1,325		2	1,325	na	0P	
	2		006	na	OURT	BALBOA COURT
\$1,636 \$	2		737	=	AUGUST MADER ROAD	AUGUST M
\$2,227 \$6,593 \$	2		2,970	=	Nm	ASHLEY LANE
\$57 \$57	2	3 20.5	228	na	URT	ARMIJO COURT
\$1	4	3 20.5	4,168	na	DD ROAD	APPLEWOOD ROAD
√ √ \$2,411 \$2,411		23	2,411	na	0	ANYA ROAD
086'LS A D86'LS A A		22.5	086'2	вu		ANGEL RD
		22	3,341	11	AD	ALBINO ROAD
	2	2	6,912	na	OAD	ALAMOS ROAD
イ イ \$1,648 \$1,648		1 27	1,684	na	DRIVE	ACADEMY DRIVE
	_	- 1	0			0
Double Shoulder LF @ .25 Eradication @ \$2,22If Total	Single	Width	Road Length	Striped	Street	Striping by Street

124			121		119	118	117	116	115	114	113	112	111	110	.60T	80T	107	106								_	97	96		94	93			9			86	85	-	_	10		79	78		-	_	_	73		70	69	-	_	66
	WINDSONG ROAD	WEST MEADOWLARK LANE	WEST LA ENTRADA	WEST ELLA DRIVE	WATSON COURT	VISTA DEL SOL	VILLA DE PAZ	VIERDA DE CHAPARRAL	VERONICA COURT	VALVERDE RD WEST	VALLE VISTA RD	UVA ROAD	TODO JUNTOS ROAD	TIERRA ENCANTADA	TIERRA DE CORRALES ROAD	THANES WAY	TERESITA COURT	TENORIO ROAD	TARGHETTA ROAD	TARGET ROAD	STELLA LN	SOL DE ORO	SILVA COURT	SIERRA VISTA	SHERLOCK COURT	SAVANNAH LN	SANTA MARIA	A ANDRES	SAGEBRUSH DRIVE	RICHARD ROAD	RECLINING ACRES	RANCHITOS ROAD	OUIRKS LANE	PRIESILY ROAD	PERECECTO LOPEZ ROAD	PEREA LANE	PASEO TOMAS MANTOYA	PASEO DE DULCELINA	PASEO DE CORRALES	PASEO CESAR CHAVEZ	DESCIN ROAD	OLD CHURCH ROAD	NOBLES LANE	MOUNTAIN SHADOWS	MORNING SUN TR	MOCKINGBIRD LANE	MISSION VALLEY ROAD	MISSION RIDGE ROAD	MIKEALA ROAD	MESA VISTA	MARTHA COURT	MARIQUITA ROAD	MANZANO DRIVE	MADELINE COURT	LOMA DEL ORO
	-	ANE	-	-	na	na		na	na	na	-	na	-	1	ROAD II	na	1	na	na	=	na	na	na	D O	na	=	na	-	=	-	-	-	na			na	II II		-	- :	-	-	na	ROAD			=		na	=	na	eu	na	na	na
323,100	2,476	8,157	6,058	9,355	379	230	4,921	444	213	1,452	1,378	1,113	4,304	7,885	2,074	1,209	259	1,620	1,033	1,686	1,400	220	209	1,988	1,020	1.844	1.070	F 828	8,292	2,123	3,270	4,600	967	2,00	4,248	1,613	5,525	1,600	1,360	3,637	1,907	6,588	1,794	3,501	2,873	2,462	4,074	2.163	3.156	1,572	216	4,155	1,318	191	1,593
	21	23	20 1	21.5	20 1	V 61	19 V	22 1	20 1	18 1	19 1	18.5 V	23	22 1	22 1	23.6	22 1	19.8 V	18 1	19 V	22 1	19 V	20.5 V	Т	20 1	18.5 1	28	28	24	22 V	17 1	21.5	19.5 1	18 1	18 V	15 na	23	18 1	18.5 1	22 1	CC 0.17	17 1	18 1	20 1	21	20 1	22 V	20 1	18.5 V	23	20 1	18 1	20 1	19 V	18 1
200	2	2		~									2			2								2			,	r <	2			2		~	~		2				~	-			2				2	2					
		2						7					2	7	2	2	2				2			2			2.	4	. 2	2	8						2			2.	2						2		2	2					
	\$1,238	\$8,157	\$1,514	\$4,677	\$190	855	\$1,230	SSSS	\$53	\$363	\$344	\$278	\$4,304	\$5,891	\$1,555	\$1,209	\$194	\$405	\$258	\$421	\$1,050	\$55	\$52	\$1,988	\$255	\$461	\$1.070	5828	\$8,292	\$531	\$817	\$1,150	S242	0502	\$1,062		\$5,525	\$400	\$340	\$2,727	5835	\$1,647	S448	5875	\$1,436	\$615	\$3,055	\$541	S3 156	\$1,572	\$54	\$1,039	\$329	\$48	8665
	\$2,748						\$10,924								\$4,563		\$287										7	\$919												00,000	\$2,100			\$8,962			\$4,522		\$3.503						
	\$3,986	\$8,157	\$ 1,514	\$4,677	S190		\$12,154	SEES		\$363		\$278	\$4,304	\$5,891	\$6,117	\$1,209	\$481		\$258		s		\$52	s	\$255	\$461	\$1.070	\$1,747	\$8,292	\$531	\$817	\$1,150	S242		\$1,062		\$5,525			s	C2 62 C2	\$1,647		9,837	\$1,436		\$7,577		S6.659	\$1,572		\$1,039			8665

Match for Grants if Award Designed projects		ed and Build
Carry Over from 2021 GO Bond 2025 Grant Estimate MAP (\$728,905.56) 2024/2025 COOP (\$240,000.00)	25% 25%	\$66,740.00 -\$182,226.00 <u>-\$60,000.00</u>
Balance		-\$175,486.00
Coronado Road Reclining Acres Road		-\$473,315.00 -\$500.000.00
Balance	40	-\$1,148,801.00



C De Baca Road (Newly Discovered)



C De Baca Road

131

Public Works Department

Thank you for your time

132



6565 Americas Parkway NE, Suite 860 Albuquerque, NM (505) 336-2065

February 2024

Willage of Corrales Debt Portfolio and Plan of Finance

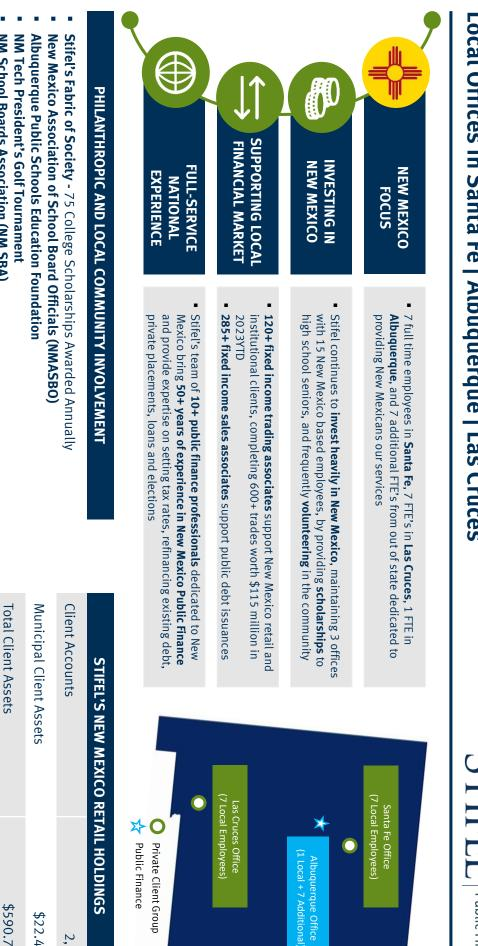








February 13, 2024 Regular Council Meeting



- **NM School Boards Association (NM SBA)**
- NM Municipal League (NMML)





ROBERT CASILLAS rcasillas@stifel.com Managing Director 602.794.4001





jleeper@stifel.com 602.794.4052 JACK LEEPER Vice President



mayl@stifel.com 303.291.5365 kcherevka@stifel.com johnsonjill@stifel.com 602.794.4014 602.794.4009 Asst. Vice President **KEN CHEREVKA**



Source: Stifel Internal Records as of October 3, 2023

\$590.7 mil

\$22.4 mil

2,300

134

JILLIAN JOHNSON Associate

breib@stifel.com 602.794.4053

Associate



BLAKE BRE

Historical Assessed Valuations & Mill Levies

- 02 Debt Profile
- **03** Proposed Plan of Finance

4 Sale Type Comparison

Disclosure

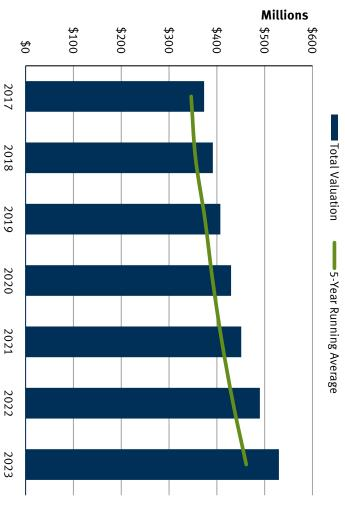
any services provided by Stifel as they relate to our role as financial advisor should not be construed as those of an underwriter or placement agent. an issuer with respect to the issuance of municipal securities, including advice with respect to the structure, timing, terms and other similar matters. Accordingly Stifel, Nicolaus & Company, Incorporated ("Stifel") is providing the information for discussion purposes and is declaring that it has done so within the regulatory "financial advisory relationship" shall be deemed to exist when a firm enters into an agreement to render financial advisory or consultant services to or on behalf of framework of MSRB Rule G-23 as a financial advisor, as defined therein, and not an underwriter to the issuer for this proposed issuance of municipal securities. A

and/or counsel as you deem appropriate. you should be aware that any proposed indicative transaction could have accounting, tax, legal or other implications that should be discussed with your advisors on information currently available to Stifel or its sources and are subject to change without notice. Stifel does not provide accounting, tax or legal advice; however, other than Stifel. While we believe such information to be accurate and complete, Stifel does not guarantee the accuracy of this information. This material is based not relied upon as an indication that such an offer will be provided in the future. Where indicated, this presentation may contain information derived from sourcess any securities and are not a commitment by Stifel to provide or arrange any financing for any transaction or to purchase any security in connection therewith and may materials are achievable or will be available at the time of any contemplated transaction. These materials do not constitute an offer or solicitation to sell or purchase only. All terms and conditions are subject to further discussion and negotiation. Stifel does not express any view as to whether financing options presented in these These materials have been prepared by Stifel for the client or potential client to whom such materials are directly addressed and delivered for discussion purposes

Historical Assessed Valuations & Mill Levies

Historical Assessed Valuations*





Village's Authorized but Unissued Bonds

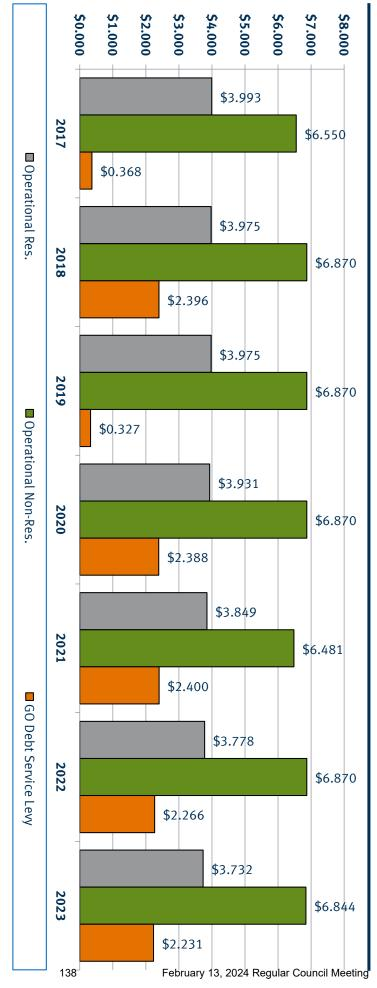
\$4,000,000

8.1%	\$529,758,611	\$55,331,686	\$474,426,925	2023
8.7%	489,997,493	48,934,183	441,063,310	2022
4.9%	450,905,748	46,406,950	404,498,798	2021
5.5%	429,797,586	42,839,508	386,958,078	2020
4.0%	407,309,795	42,108,128	365,201,667	2019
4.9%	391,557,707	41,173,936	350,383,771	2018
5.5%	373,402,511	41,838,835	331,563,676	2017
Annual % Change	Total Valuation	Total Non- Residential	Total Residential	Tax Year

2031	2030	2029	2028	2027	2026	2025	2024	Current	Calendar Year Ending	
\$21,190,344	\$20,772,451	\$20,315,623	\$19,829,024	\$19,337,624	\$18,806,390	\$18,126,285	\$17,365,278	\$16,454,356	Additional Capacity	7

Historical Tax Rates*





Vilage of Corrates Historical Tax RatesOperational Tax RatesGO Totals Debt Service LevyTax YearResidentialNon-ResidentialApplies to All 3.993 ResidentialNon-Residential20173.993 6.550 0.368 4.361 6.918 2018 3.975 6.870 0.327 4.302 9.266 2020 3.931 6.870 2.388 6.319 9.258 2021 3.849 6.870 2.400 6.249 8.881 2022 3.778 6.870 2.266 6.044 9.136	\$9.075	\$5.963	\$2.231	\$6.844	\$3.732	2023
Vilage of Corratorial Tax RatesOperational Tax RatesGO Debt Service LevyTotals Debt Service LevyResidentialNon-ResidentialApplies to AllResidential3.993 6.550 0.368 4.361 3.975 6.870 2.396 6.371 3.931 6.870 0.327 4.302 3.849 6.481 2.400 6.249	9.136	6.044	2.266	6.870	3.778	2022
Vilage of Corrates Historical Tax RatesOperational Tax RatesGO Debt Service LevyTotals Debt Service LevyResidentialNon-ResidentialApplies to All 3.975 ResidentialResidential 3.975 6.870 2.396 6.371 3.975 6.870 0.327 4.302 3.931 6.870 2.388 6.319	8.881	6.249	2.400	6.481	3.849	2021
Vilage of Corratorical Tax RatesOperational Tax RatesGO Debt Service LevyTotals Operationu 15ResidentialNon-ResidentialApplies to All 0.368ResidentialTotals Maximum 153.9756.5500.3684.361 6.8704.302	9.258	6.319	2.388	6.870	3.931	2020
Vilage of Corrales - Historical Tax Rates Operational Tax Rates GO Debt Service Levy Totals (Maximum 15 Residential Non-Residential Applies to All Residential 3.993 6.550 0.368 4.361 3.975 6.870 2.396 6.371	7.197	4.302	0.327	6.870	3.975	2019
Vilage of Corrales - Historical Tax Rates Operational Tax Rates GO Debt Service Levy Totals (Maximum 15 Residential Non-Residential Applies to All Residential 3.993 6.550 0.368 4.361	9.266	6.371	2.396	6.870	3.975	2018
Village of Corrales - Historical Tax Rates Operational GO Totals Tax Rates Debt Service Levy (Maximum 15 Residential Non-Residential Applies to All Residential	6.918	4.361	0.368	6.550	3.993	2017
Village of Corrales - Historical Tax Rates GO Debt Service Levy	Non-Residential	Residential	Applies to All	Non-Residential	Residential	Tax Year
Village of Corrales - Historical Tax Rates	als 15 Mills)	Tot (Maximum	GO Debt Service Levy	itional Rates	Opera Tax l	
			lles - Historical Tax Rates	Village of Corra		







							ıcil
General Obligation Bonds	Purpose	Dated Date	Original Par	Outstanding Par	Outstanding Par Coupon Range Final Maturity Call Date	Final Maturity	Call Date
General Obligation Bonds, Series 2022	Improvements	5/20/2022	\$1,935,000	\$1,730,000	1.62%-2.38%	8/1/2031	Non-Callable 4
General Obligation Bonds, Series 2021A	Improvements	1/21/2022	1,376,894	1,091,894	0.28%-1.34%	8/1/2031	Non-Callable
General Obligation Bonds, Series 2021	Improvements	7/23/2021	2,065,000	1,100,000	0.14%-1.08%	8/1/2031	Non-Callable
General Obligation Bonds, Series 2020	Improvements	12/18/2020	1,123,106	149,094	0.32%-1.17%	8/1/2030	۳ Non-Callable
General Obligation Bonds, Series 2018	Improvements	11/16/2018	2,000,000	665,000	2.19%-3.05%	8/1/2030	8/1/2028

Total Par Amount Currently Outstanding:

\$5,735,988

5
I
Ģ
It
D
eb
t
0
Outst
ä
tan
ndir
8 u
• •
Sum
n
nmar
J
Ġ
Ö



			+							*	
Y	Levy	Existing	Annual DS	Interest	Coupon	Principal	Annual DS	Interest	Coupon	Principal	Calendar Year
niu	Est. Mill	Total		1	8/1			1	8/1		Due:
				ne	None			ne	None		Call Provisions:
				ne	None			ne	None		Enhancement:
				0,000	\$1,730,000			1,894	\$1,091,894		Current Par:
				5,000	\$1,935,000			6,894	\$1,376,894		Original Par:
				2022	5/20/2022			2022	1/21/2022		Dated Date
				P2 (NMFA)	Series 2022 (NMFA)			1A (NMFA)	Series 2021A (NMFA)		Series:
			sp	General Obligation Bonds	neral Oblig	Ger	S	General Obligation Bonds	neral Oblig	Ge	Type:
				VILLAGE OF CORRALES	ILLAGE OF	<		VILLAGE OF CORRALES	ILLAGE OF		Issuer:
\$26,122		\$1,100,000	\$154,582	\$5,488		\$149,094	\$738,977	\$73,977		\$665,000	Total:
0%	1.080%	75,000					ties	Targeted Defeasance Maturities	eted Defeas	Targ	2031
0%	1.000%	75,000	22,083	255	1.170%	21,828	97,898	2,898	3.050%	95,000	2030
0%	0.890%	75,000	22,083	484	1.060%	21,599	100,662	5,662	2.910%	95,000	2029
0%	0.740%	75,000	22,083	683	0.930%	21,400	103,237	8,237	2.710%	95,000	2028
0%	0.610%	125,000	22,083	849	0.780%	21,234	105,735	10,735	2.630%	95,000	2027
%0	0.470%	145,000	22,083	978	0.610%	21,105	108,167	13,167	2.560%	95,000	2026
0%	0.350%	265,000	22,083	1,076	0.470%	21,007	110,514	15,514	2.470%	95,000	2025
0%	0.250%	\$265,000	\$22,083	\$1,162	0.410%	\$20,921	\$112,765	\$17,765	2.370%	\$95,000	2024
on Interest	Coupon	Principal	Annual DS	Interest	Coupon	Principal	Annual DS	Interest	Coupon	Principal	Calendar Year
8/1				1	8/1			1	8/1		Due:
None				ne	None			/2028	11/16/2028		Call Provisions:
None				ne	None			ne	None		Enhancement:
\$1,100,000	Ş			,094	\$149,094			,000	\$665,000		Current Par:
\$2,065,000	ŚŻ			3,106	\$1,123,106			0,000	\$2,000,000		Original Par:
7/23/2021	7			/2020	12/18/2020			/2018	11/16/2018		Dated Date
2021	Series 2021 (NMFA)			Series 2020 (NMFA)	Series 202			18 (NMFA)	Series 2018 (NMFA)		Series:
Pbliga	General Obligation Bonds	Ge	ds	General Obligation Bonds	neral Obliຄ	Ger	s	General Obligation Bonds	neral Oblig	Ge	Type:
E OF CC	VILLAGE OF CORRALES	<		CORRALES	VILLAGE OF CORRAL	<		VILLAGE OF CORRALES	ILLAGE OF		lssuer:

141

Total: 2029 2030 2031 2027 2028 2025 2026 \$1,091,894 186,894 130,000 125,000 125,000 135,000 140,000 100,000 0.540% 0.860% 0.710% 1.340% 1.280% 1.180%1.020% \$53,832 \$1,145,725 6,593 8,627 9,383 2,504 3,784 5,318 7,668 143,627 189,398 149,383 103,784 135,318 131,593 132,668 \$1,730,000 156,000 175,000 165,000 165,000 165,000 284,000 240,000 2.330% 2.380% 2.270% 2.220% 2.190% 2.120% 2.030% \$147,954 \$1,877,954 18,801 11,303 15,188 24,822 29,694 3,713 7,557 308,822 159,713 190,188 183,801 172,557 176,303 269,694 \$5,043,360 424,921 511,594 524,883 572,833 821,828 472,882 731,926 1.585 1.371 0.773 0.860 0.930 0.954 1.042

February 13, 2024 Regular Council Meeting





Pebt Service (\$000\$) \$1,000 \$1,000 \$1,000 \$200 \$600 \$400 \$600 \$200 \$600 \$200 \$600 \$200 \$600 \$200 \$600 \$200 \$600 \$200 \$600 \$200 \$600 \$200 \$600 \$200 \$600 \$200 \$1,5 \$200 \$1,5 \$200 \$1,5 \$200 \$1,5 \$200 \$1,5 \$200 \$1,5 \$200 \$1,5 \$200 \$1,5 \$200 \$1,5 \$200 \$1,5 \$200 \$1,5 \$200 \$1,5 \$200 \$0,5 \$200 \$1,5 \$200 \$1,5 \$200 \$0,5 \$200 \$1,5 \$200 \$1,5 \$200 \$1,5 \$200 \$1,5 \$200 \$200 <t< th=""><th>Before Defeasance</th><th>Escrow Investment:</th><th>Net Present Value Savings:</th><th>Amount:</th><th>Bonds and Maturities Defeased:</th><th>Estimated Date of Defeasance:</th><th>Summary of 2024 Cash Defeasance (Series</th><th></th></t<>	Before Defeasance	Escrow Investment:	Net Present Value Savings:	Amount:	Bonds and Maturities Defeased:	Estimated Date of Defeasance:	Summary of 2024 Cash Defeasance (Series	
Sept Service (\$000\$) \$1,000 \$1,000 \$800 \$200 \$600 \$200 \$610	After 2024 Cash Defeasance	State and Local Government Securities (SLGS)	\$14,820.52 (7.8%)	\$209,217.98	Series 2018 – 5/1/2029 (Callable 11/16/2028) Series 2018 – 5/1/2030 (Callable 11/16/2028)	May 9, 2024	efeasance (Series 2018 Bonds)	
\$0.0 \$0.0 \$0.0 \$1.0 \$1.0 \$1.0 \$1.0 \$1.0	142		F	ebrua	ıry 13, 2024 Re	egular Co	uncil Me	eting

0
Ξ
-
5
H
D
ā
Ξ.
3
S
-
P
J
-
S
3
2
3
0
<
1
G
4
Ζ
D

Ø
3
Ē
D

T)
IFEI	
Public Finar	
lance	

Outstand	ing pept	Summai	Outstanding Debt Summary – GRI Revenue	evenue					
									eting
GRT Revenue Bonds	3onds		Purpose	Dated Date	Original Par	Outstanding Par	Coupon Range	Final Maturity	Call Date
GRT Revenue E	GRT Revenue Bonds, Series 2020	20	Improvements	5/1/2020	\$1,000,000	\$813,966	0.96%-2.41%	5/1/2035	Non-Callable
GRT Revenue B	GRT Revenue Bonds, Series 2014	14	Improvements	1/21/2014	3,445,000	1,945,000	2.00%-4.20%	5/1/2033	5/1/2024 gular
Total Par Amo	Total Par Amount Currently Outstanding:	tstanding:	·			\$2.758.966			024 Re
		tətanınış.				24,7 70,700			13, 20
Issuer:		VILLAGE OF CORRALES	CORRALES		~	VILLAGE OF CORRALES			ary
Type:	Hold Harmless Gr	oss Receipts Ta	Hold Harmless Gross Receipts Tax Refunding and Revenue Bonds		Hold Harmless Gross R	Hold Harmless Gross Receipts Tax Refunding and Revenue Bonds	and Revenue Bonds		ebru
Series:		Series 2014 (Pubic)	14 (Pubic)			Series 2020 (NMFA)			Fe
Dated Date		1/21/2014	2014			5/1/2020			
Original Par:		\$3,445,000	5,000			\$1,000,000			
Current Par:		\$1,945,000	5,000			\$813,966			
Enhancement:		None	ne			None			
Call Provisions:		5/1/2024 @ par	4 @ par 1			None		Total Evicting	Ent Courses 43
Calondar Voar	Drincipal	Courson Jr	Interact		Drincipal	+10		Dobt Conving	Batio
2024	\$165,000	3.000%		\$240,993		1.000% \$12,923	\$76,137	\$317,130	5.5x
2025	170,000	3.125%	71,043	241,043	63,846 1.	1.030% 12,291	76,137	317,180	5.5x
2026	175,000	4.000%	65,730	240,730	64,504 1.	1.080% 11,634	76,138	316,868	5.5x
2027	180,000	4.000%	58,730	238,730	65,200 1.	1.170% 10,937	76,137	314,867	5.5x
2028	190,000	4.000%	51,530	241,530	65,963 1.	1.260% 10,174	76,137	317,667	5.5x
2029	195,000	4.000%	43,930	238,930	66,794 1.	1.350% 9,343	76,137	315,067	5.5x
2030	205,000	4.000%	36,130	241,130	67,696 1.	1.420% 8,441	76,137	317,267	5.5X
2031	215,000	4.200%	27,930	242,930	68,657 1.	1.760% 7,480	76,137	319,067	5.5x
2032	220,000	4.200%	18,900	238,900	69,866 1.	1.900% 6,272	76,138	315,038	5.5x
2033	230,000	4.200%	9,660	239,660	71,193 2.	2.100% 4,944	76,137	315,797	5.5X
2034	7 8	funding (Refunding Opportunity		72,688 2.	2.280% 3,449	76,137	76,137	22.8x
2035		S C C	ppor correct		74,345 2.	2.410% 1,792	76,137	76,137	22.8x
	+		+	+) .)					

Fiscal Year Ending June 30 2018 2019 2020 2021 2022 Revenues \$1,729,689 SSGRT 1,038,086 1,055,449 1,204,133 1,056,132 Revenues HHGRT 301,198 308,465 301,244 209,162 \$9,322 Pledged Revenues \$1,739,011 Total 1,339,284 1,357,376 1,363,914 1,413,295

Total:

\$1,945,000

\$459,575

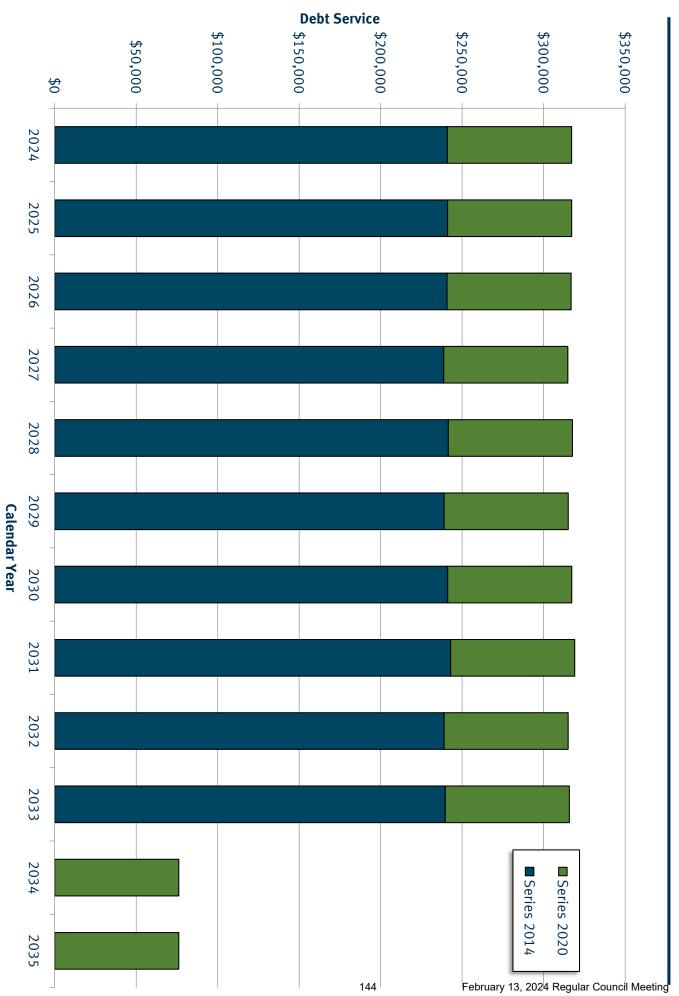
\$2,404,575

\$813,966

\$99,679

\$913,645 76,137 76,137 76,137 76,138

\$3,318,220



Debt Map – GRT Revenue

STIFEL Public Finance

Current Refunding Opportunity



- Only maturities that produced positive net savings were included in this analysis
- The Village may be able to achieve an estimated \$100,000 (6.11%) Net Present Value Savings by issuing tax-exempt Hold Harmless GRT Revenue Refunding Bonds, based upon NMFA interest rates at the time of sale and other assumptions.

\$	Net PV Savings:			:			\$206,424	Total Savings
\$ 157,140	funding DSRF:	Plus: Cost of Refunding DSRF:					\$8,975	Avg. Annual Savings
\$ (242,930)	of Prior DSRF:	Less: Release of Prior DSRF:					6.11%	NPV Savings (%)
\$ 184.140	om cash flow:	PV of savings from cash flow:					\$98,349	NPV Savings (\$)
\$ 184,140	\$ 206,424	211,846 \$ 1,781,846	211,846	\$ 1,570,000 \$	\$ 1,988,270	Totals	5.58	Avg. Life (Years)
19,811	24,557	215,103	5,103	210,000	239,660	2033	ר ס ס	A 1:6- (V)
19,737	23,857	215,044	10,044	205,000	238,900	2032	\$12,200	Positive Arbitrage
19,503 🛱	22,987	219,943	14,943	205,000	242,930	2031	5.58%	Escrow Yield
18,644	21,427	219,703	19,703	200,000	241,130	2030		
22,041	24,724	214,206	24,206	190,000	238,930	2029	3 02%	All-In TIC
20,813	22,764	218,766	28,766	190,000	241,530	2028	4.12%	Avg. Ref. Coupon
19,042	20,302	218,428	33,428	185,000	238,730	2027	Φ1,010,000	
21,662	22,550	218,180	38,180	180,000	240,730	2026	¢1 610 000	Definded Dar
\$ 22,888	\$ 23,256	\$ 42,474	37,474	\$ 5,000 \$	\$ 65,730	2025	\$1,570,000	Par Amount
Savings B	Savings	Debt Service	Interest	Principal	Debt Service	Year	5/9/2024	Issuance Date
P	Gross		Refunding Bonds	Ref	Being Refunded*	Maturity		
y 13					Bonds		Tax-Exempt	Tax Status
3, 20		Estimated Savings	E				atistics	Refunding Statistics
(7) 24 Re	(6)	(5)	(4)	(3)	(2)	(1)		

1. Preliminary and subject to change. **Total Savings**

\$206,424

Net PV Savings as a Percent of Refunded Bonds:

6.11%

- \sim Interest rate assumptions are based on current NMFA rates.
- ω Issuer's actual results may differ.
- 4 Results include the release of the prior Debt Service Reserve Fund (DSRF) and creation of a new DSRF on the Refunding Bonds
- ᠬ Costs of issuance are estimates for discussion purposes.

9 Analysis was performed with no changes to the term or the structure of the debt service from the currently outstanding issue.

Bond Yields -0.30% -0.20%	NPV Savings \$125,353 116,291	Refunded Par 7.786% 7.223%
-0.10%	107,290	6.664%
0.00%	98,349	6.109%
0.10%	89,479	5.558%
0.20%	80,658	5.010%
0.30%	71,895	4.466%





τ
ىم
ŝ
Ð
Ē
S

				Та	x Impact a	Tax Impact and Debt Service Schedules	ervice Sch	edules				
				Curi	rent Debt S	Current Debt Service and Mill Levy Schedule	Mill Levy S	Schedule				
Calenda Year	Calendar Growth Year Factor	Projected Assessed Valuation	Existing Projected GO Debt Service ⁽¹⁾ Debt Service	Projected GO Debt Service	Expected 2024 Defeasance	Projected GO Debt Service	Anticipated Mill Levy	Series 2024 Spring Sale ⁽²⁾	Series 2024 Series 2026 Spring Sale ⁽²⁾ Spring Sale ⁽²⁾	Levy for Excess Cash	Projected Total Debt Service	Projected Mill Levy
							95%	\$2,400,000	\$1,600,000			95%
2024	8.11%	\$529,758,611	\$982,494	\$2.231	(\$5,662)	\$976,832	\$2.231			\$145,965	\$1,122,797	\$2.231
2025	3.00%	545,651,369	821,828	1.585	(\$5,662)	816,166	1.574	\$430,000			1,246,166	2.404
2026	3.00%	562,020,910	731,926	1.371	(\$5,662)	726,264	1.360	553,000			1,279,264	2.396
2027	3.00%	578,881,538	572,833	1.042	(\$5,662)	567,171	1.031	390,500	\$360,000		1,317,671	2.396
2028	0.00%	578,881,538	524,883	0.954	(\$5,662)	519,221	0.944	395,000	405,000		1,319,221	2.399
2029	0.00%	578,881,538	511,594	0.930	(\$99,280)	412,314	0.750	208,500	303,000		923,814	1.680
2030	0.00%	578,881,538	472,882	0.860	(\$96,449)	376,434	0.685	255,500	295,250		927,184	1.686
2031	0.00%	578,881,538	424,921	0.773		424,921	0.773	84,750	62,250		571,921	1.040
2032	0.00%	578,881,538						307,000	265,250		572,250	1.041
2033	0.00%	578,881,538						138,000	88,000		226,000	0.411
2034	0.00%	578,881,538						141,750	84,000		225,750	0.411
Totals:			\$5,043,360		(\$224,039)	(\$224,039) \$4,819,322		\$2,904,000	\$1,862,750	\$145,965	\$9,732,037	
Actual											Max Rate	\$2.404
(1) Rep (2) Assi	resents the umes suffic	Represents the City's previously issued Series 2018, 2020, 2021, 2021B and 2022 General Obligation Bonds. Does not include any debt secured i Assumes sufficient voter authorization. Structures in bonds sold Spring 2024 and 2026 with first interest payment dates each following February.	rissued Series 20 ization. Structure	018, 2020, 202: es in bonds sold	1, 2021B and 2 Spring 2024	2022 General O and 2026 with	bligation Bonc first interest p		Does not include any debt secured by Gross Receipts Taxes. nent dates each following February.	ured by Gross F ruary.	Receipts Taxes.	Page 15

<u>November 2023 Election – Bond Authorization</u>

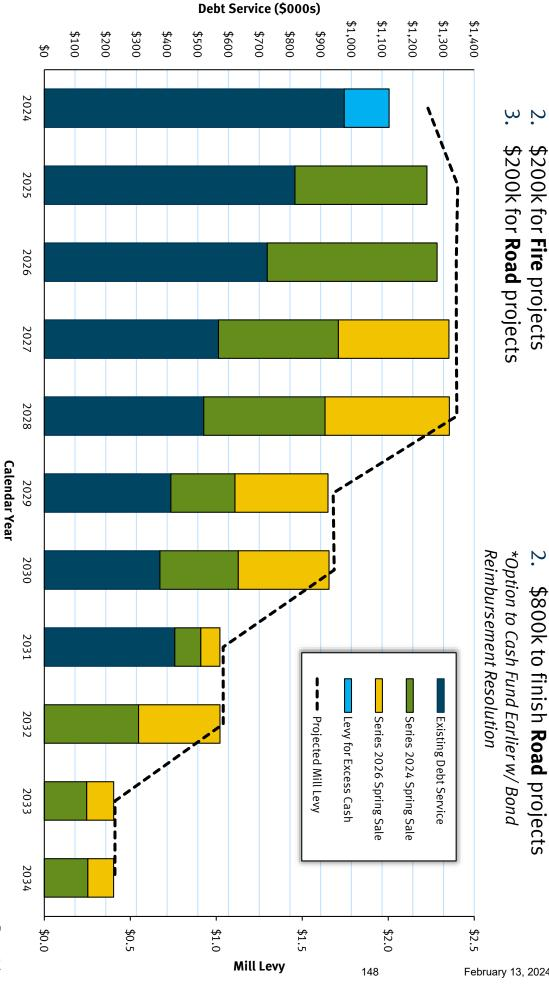
- space purposes **\$2,000,000** – Approved to acquire property, easements and other rights-of-way for farmland preservation (real estate) and open
- way and equipment for fire department facilities **\$1,000,000** – Approved to study, plan, furnish, landscape, enhance and otherwise improve, an to acquire property, other rights-of
- \$1,000,000 Approved to study, design, develop, construct, reconstruct, rehabilitate, renovate, expand, furnish, landscape, enhance and otherwise improve, an to acquire property, other rights-of way and equipment for road and flood control facilities

Public Finance	



- Debt structure listed below illustrates the two sales:
- ✓ 2024 sale: \$2.4 million of authorization
- \$2.0M to Farmland (real estate)

- 2026 sale: \$1.6 million of authorization <u>+</u> \$800k to finish **Fire** projects



Sale Type Analys
5
\$2,400,000 0
f Bond
Authorization

Public Finance	_

1	Mid June - 2024	Early May - 2024	Closing and Funding
\$19,803.29	\$288,635.05	\$308,438.35	Avg. Annual Debt Service
\$106,987.18*	\$2,665,865.40	\$2,848,770.83	Total Debt Service
0.38%	2.47%	2.84%	Arbitrage Yield
0.94 %	3.10%	4.05%	All-In TIC
ebrua	\$2,400,000.00	\$2,517,644.65	Total Sources & Uses
18,052.47	None	18,052.47	Underwriter's Discount
\$37,592.18	62,000.00	99,592.18	Cost of Issuance
\$62,000.00	\$2,338,000.00	\$2,400,000.00	Project Fund
egular	None	207,644.65	Bond Premium
Coun	\$2,400,000.00	\$2,310,000.00	Par Amount
Net Difference	Private Placement – NMFA	Capital Markets – Bond Sale	Bond Statistics
eting			

* Represents the net total debt service difference adjusted downward to account for the additional project fund amount and associated interest.

Structural & Other Considerations:	ations:
CAPITAL MARKETS – BOND SALE	PRIVATE PLACEMENT - NMFA
 More flexible underwriting process – allows Village more time to identify, 	Receive less project fund amount due to costs
negotiate and lock in real estate contracts	Lower transactional costs
Receive full project fund amount	Lower cost of borrowing
 Can utilize bank qualification to lower interest rate 	 NMFA structure requires bond proceeds to be held
Issuer will receive & control funds at closing	with a Trustee and requires an ongoing requisition
 Higher transactional costs 	process
Can invest unspent bond proceeds to offset high costs (ex. 1-yr UST = 4.8%	 10-year call option; shorter may be available at an
or approx. \$116,000 in earnings)	increase in interest rates
More call option flexibility – may increase interest rate	Faster sale process with less interest rate risk
Reimbursement from proceeds for projects that have already started	Less work for all parties including Issuer's staff
 Allows local residence to participate by purchasing your bonds 	No additional CDU required for the Issuer related
 CDU – Issuer required to upload updated operating data every year on EMMA 	to 15c2-12

Finance Schedule – Private Placement (NMFA)

STIFE	
Public Finance	

11 12 13 14 15	
6 8 2	
	17

Mar	March 2024 S M T	024 T	≤	코	n	
					•	
					Ц	
ω	4	J	6	7	∞	9
10	11	12	13	14	15	16
17	18	19	20	21	22	23
24	25	26	27	28	29	30
31						
24 31	25	26	27	28	N	9

Apri	oril 2024	24				
S	Μ	Т	۷	ΤH	F	S
	1	2	ω	4	ო	6
7	00	9	10	11	12	13
14	15	16	17	18	19	20
21	22	23	24	25	26	27
28	29	30				

May	202	4				
S	Μ	٦		Ŧ		S
			1	2		4
J				9	10	11
12				16		18
19	20	21	22	23		25
26				30	31	

																						L
May 6 th	May 6 th	May 1 st	April 25 th	April 23 rd	April 18 th	April 11 th	April 3 rd	April 2 nd	April 1 st	March 29 th	March 20 th	March 18 th	March 8 th	March 4 th	February 28 th	February 21 st	February 19 th	February 13 th	February 9 th	DATE	Village Council Meeting 2 nd and 4 th Tuesday of t	
CDU Posting with EMMA	Closing and Funding	Pre-close, sign off from Bond Counsel	Closing Memorandum	Village Council Meeting – Review pricing results	Request Bonding Capacity Certificate	Final Official Statement to Underwriter Due	Publication Notice of Adoption in the local newspaper (30-day AG wait period begins)	Bond Pricing and Sale – Lock in Interest Rates and BPA <i>Consult with Underwriter on Timing</i>	Pre-Pricing Call – as needed	Holiday - Good Friday	Post Preliminary Official Statement	Due Diligence Call with Underwriters	Credit Rating Received	Engage Underwriters	Rating Meeting and Presentation	Draft Preliminary Official Statement Distributed	Holiday - Presidents Day	Village Council Meeting – Stifel Presentation, Discuss Bond Sale	Agenda Language Distributed for Village Council Meeting	ACTION	Village Council Meeting 2 nd and 4 th Tuesday of the month Posting POS Posting POS	
Accudisclose	All Parties	BC	Stifel	Village	Village, Stifel	Stifel, BC	BC	Village, Stifel, UW	Village, Stifel, UW		Stifel, BC	All Parties	Village, Stifel	Stifel	Village, Stifel	BC		Village, Stifel	BC	esponsible Parties	Holidays	

February 13, 2024 Regular Council Meeting